

Application No.: *V-2018-025(d)*

Attachment "C"

Advertisement, Courtesy Notice, and Posting

Ross Stores Inc

VARIANCE

V-2018-025(d)

A RESOLUTION OF THE MAYOR AND TOWN COUNCIL OF THE TOWN OF CUTLER BAY, FLORIDA, APPROVING A VARIANCE APPLICATION FOR ROSS LOCATED AT 18437 S. DIXIE HIGHWAY, TO PERMIT SIX (6) BANNER SIGNS WHERE FOUR (4) PER YEAR ARE PERMITTED; AND PROVIDING FOR AN EFFECTIVE DATE.

MOVIES

'Ant-Man' sequel brings female characters to the forefront

BY MIKE CIDONI LENNOX Associated Press

LOS ANGELES

The "Ant-Man" sequel may be about tiny superheroes, but the film is making a big statement about female empowerment by featuring Evangeline Lilly's The Wasp not only in the title, but giving her a larger stake in Marvel's sprawling movie franchise.

"Ant-Man and The Wasp" - the 20th film in the Marvel cinematic universe, which includes "Black Panther," "Iron Man," and "Avengers: Infinity War" — is the first one in the series to include a female character in a title role. The prominence of The Wasp, a character who has major roles in the "Ant-Man" and "Avengers" comic books, comes after years of fan anticipation for a female Marvel superhero to get her own film. Scarlett Johansson has expressed her desire to see her character, Black Widow, get a standalone film, but Marvel Studios has kept her primarily in its marquee

'Avengers" films. "You know, I've asked myself the same question: Are we making a mountain out of a molehill?" Lilly said during a recent interview when asked about being featured in a Marvel film's title. She said after considering it

more closely, "'No, actually, this is kind of a big deal, and this is about

The film is the sequel to 2015's "Ant-Man," which introduced Paul Rudd as a thief enlisted by Michael Douglas' Hank Pym to become a do-gooder. The original earned more than \$180 million in North America and \$500 million at the global box office. The sequel is the third Marvel Films release this year, but it largely steers clear of the developments in the blockbuster "Avengers: Infinity War."

The Wasp was a comicbook favorite of director Peyton Reed, who teased her appearance in future Marvel films with a cameo of her supersuit at the end of "Ant-Man."

He said it was important that The Wasp be a fully-formed hero and not bound by stereotypes.


"I worked really closely with Evangeline, and we talked about, 'Now we're going to have a chance to make a fully-formed hero, and we want her to be as dimensional as possible. And we don't want her to be a hero who is always glammed up with hair and makeup. We wanted her to be a little sweaty. And we want her, like, when that helmet comes off, her hair is in a ponytail, because that's the practical thing you would

do,' " Reed said. Lilly's role isn't the



Paul Rudd, top, Evangeline Lilly, below left, and Hannah John-Kamen, below right, in 'Ant-Man and the Wasp.'





only prominent female character in the film. Hannah John-Kamen plays Ghost, a villain bent

on sowing discord among powerful institutions, in a role that was initially written for a man.

"It's amazing, as a female, to play such a strong character ... so that people can look up to that 1990s' set "Captain Marand see that, 'Yeah, this is a progression," " said John-Kamen, who is in her biggest role yet after starring in the Canadian sci-fi series "Killjoys" and having small roles in "Ready Player One" and "Tomb Raider."

"There is so much more going on in this film that represents female energy, that represents female stories, that represents female struggle, and that represents female pow-

er," Lilly said.
"In this film, I'm very proud to say I recognize authentic female power in that it's powerful to be vulnerable, it's powerful to be elegant, it's powerful to be graceful and nurturing and kind and forgiving and compassionate and generous ... things that tend to be typically categorized as weaknesses.

Marvel's first film based solely on a female supernero will be the vel," which stars Brie Larson in the title role and is slated for release next vear. "Ant-Man and The

Wasp" is the first Marvel film to be released after April's "Infinity War," which upended the franchise and set up a fourth "Avengers" film that will be released next summer.

The "Ant-Man and The Wasp" cast are keeping any secrets about that film closely guarded. During a recent interview, Rudd started to answer a question about his character's role going forward in Marvels films.

"A funny story, because, you know, in 'Avengers 4,' " he said, before pretending to be hit in the neck with a dart and falling out of his chair.

Douglas said before his first Comic-Con panel about the original "Ant-Man," he underwent secrecy tests — and thought he might have to give blood — to prove that he could keep from spoiling that film's secrets.

While he thought it was a bit much at the time, Douglas said he has grown to appreciate what Marvel Films has done and the care they take to avoid spoilers for fans.

"Marvel has done this amazing job of creating buzz just for people not knowing what exactly is going to happen," Douglas said.

"We do not want to spoil things for people. There are people out there hired to try and find things out," Rudd said. "It's an amazing, intense thing to be a part of."



TOWN OF CUTLER BAY NOTICE OF PUBLIC HEARING

The Town of Cutler Bay will be holding a public hearing on Wednesday, July 18, 2018 at 8:00 p.m., or as soon thereafter as possible, in the Town Hall Council Chambers, 10720 Caribbean Boulevard, Cutler Bay, Florida. The purpose of the public hearing(s) is to consider the adoption of the Resolution(s) described below:

A RESOLUTION OF THE MAYOR AND TOWN COUNCIL OF THE TOWN OF CUTLER BAY, FLORIDA, APPROVING A VARIANCE APPLICATION FOR ROSS STORES INC., LOCATED AT 18437 S. DIXIE HIGHWAY, TO PERMIT FOUR (4) WALL SIGNS WHERE ONE (1) IS PERMITTED; AND PROVIDING FOR AN EFFECTIVE DATE.

A RESOLUTION OF THE MAYOR AND TOWN COUNCIL OF THE TOWN OF CUTLER BAY, FLORIDA, APPROVING A VARIANCE APPLICATION FOR ROSS STORES INC., LOCATED AT 18437 S. DIXIE HIGHWAY, TO PERMIT A WALL SIGN TO BE 511 SOUARE FEET WHERE 60 SOUARE FEET IS PERMITTED; AND PROVIDING FOR AN EFFECTIVE DATE.

A RESOLUTION OF THE MAYOR AND TOWN COUNCIL OF THE TOWN OF CUTLER BAY, FLORIDA, APPROVING A VARIANCE APPLICATION FOR ROSS STORES INC., LOCATED AT 18437 S. DIXIE HIGHWAY, TO PERMIT A WALL SIGN TO BE 144 SQUARE FEET WHERE NO SIGN IS PERMITTED; AND PROVIDING FOR AN EFFECTIVE DATE.

A RESOLUTION OF THE MAYOR AND TOWN COUNCIL OF THE TOWN OF CUTLER BAY, FLORIDA, APPROVING A VARIANCE APPLICATION FOR ROSS STORES INC., LOCATED AT 18437 S. DIXIE HIGHWAY, TO PERMIT SIX (6) BANNER SIGNS PER YEAR WHERE FOUR (4) PER YEAR ARE PERMITTED; AND PROVIDING FOR AN EFFECTIVE DATE.

A RESOLUTION OF THE MAYOR AND TOWN COUNCIL OF THE TOWN OF CUTLER BAY, FLORIDA, APPROVING A VARIANCE APPLICATION FOR ROSS STORES INC., LOCATED AT 18437 S. DIXIE HIGHWAY, TO PERMIT TWO (2) BANNER SIGNS TO BE 144 SQUARE FEET WHERE SIXTEEN (16) SQUARE FEET IS PERMITTED; AND PROVIDING FOR AN EFFECTIVE DATE.

A RESOLUTION OF THE MAYOR AND TOWN COUNCIL OF THE TOWN OF CUTLER BAY, FLORIDA, APPROVING A VARIANCE APPLICATION FOR ROSS STORES INC., LOCATED AT 18437 S. DIXIE HIGHWAY, TO PERMIT FOUR (4) BANNER SIGNS TO BE FORTY EIGHT (48) SQUARE FEET WHERE SIXTEEN (16) SQUARE FEET IS PERMITTED; AND PROVIDING FOR AN EFFECTIVE DATE.


The Town Council may continue or defer the hearing(s) to a new date and time certain without further notice provided the date and time of the continuance or deferral is announced at the hearing(s). The Resolution(s) in its entirety may be inspected at the Office of the Town Clerk during regular business hours.

Persons wishing to appeal any decisions made by the Town Council with respect to any matter considered at such hearing(s) will need a record of the proceedings and; for such purpose, may need to ensure that a verbatim record of the proceedings is made; which includes the testimony and evidence upon which the appeal is to be based (F.S. 286.0105).

Any and all interested parties may appear at the above meeting and be heard with respect to the proposed items.

In accordance with the Americans with Disabilities Act of 1990 (ADA), persons needing special accommodations to participate in these proceedings should contact the Town Clerk's Office for assistance at (305) 234-4262, no later than four (4) business days prior to such proceeding.

Debra E. Eastman, MMC Town Clerk





TOWN OF CUTLER BAY PLANNING AND ZONING DIVISION

AFFIDAVIT OF MAILING - COURTESY NOTICE

On6/29/2018, IKathryn Lyon,
mailed406 Courtesy Notices via First Class Mail. The mailing
labels were provided byCutro & Associates(copy attached),
for the purpose of informing adjacent property owners of an upcoming Public
Hearing for Application #V-2018-025 (a) thru (f)
For Office Use
Planning & Zoning Director)
Llyo
(Signature) (Date)



CERTIFICATION LETTER

City of Cutler Bay

Date: April 12, 2018

Applicant: It's Permittable, for Ross Dress for Less

Legal Description: Portion of Tract A of South Dade Shopping Center as recorded in

Plat Book 123 Page 68 of the Public Records of Miami-Dade

County, Florida.

Location: 18437 S. Dixie Highway

Type of Application: Sign Variance

This letter certifies that the attached list of property owners was prepared using the latest tax folio rolls supplied by the Miami-Dade County GIS Office as of April 10, 2018. This list includes all properties within 1,000 feet from each property line of the subject site in compliance with the City of Cutler Bay notification regulations.

Thank You,

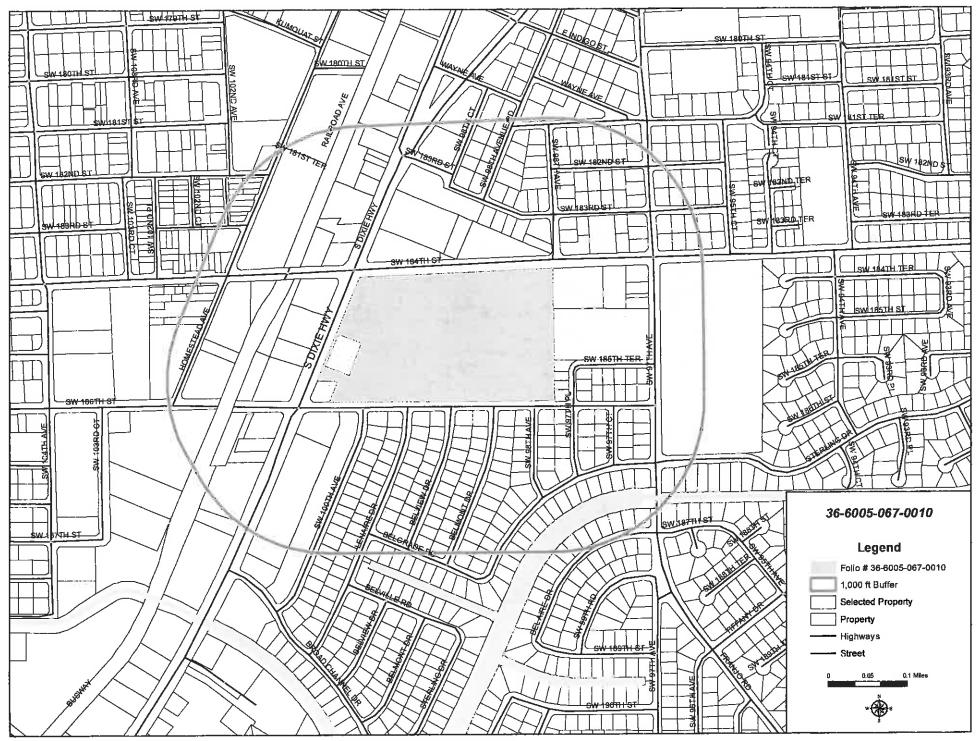
Christina Mathews

Sworn and subscribed before me this 12th day of April, 2018. She is personally known to me.

Signature of Notary



Attachment "C" (page 4 of 21)



Attachment "C" (page 5 of 21)

					Attacililent C (page 5 of 21)
FOLIO	SITE ADDRESS	NAME	MAILING ADD	CITY STATE ZIP	LEGAL
					CONT NELY133.99FT W150FT SWLY150FT E133.99FT N 55 DEG E26.96FT TO POB
3050320001451	18398 S DIXIE HWY	EUREKA SERVICE STATION 11.C	9701 NW 89 AVF.	MEDLEY, FL 33178	OR 16450-3778 0794 2 (3) COC 26044-0410 11 2007 2
3030320001431	10000 O DIAIL THE	EGNELOT GENTIOE BYPATION 1230			32 55 40 .902 AC M/L BEG 394.79FTF & 38.54FTNELY OF SW COR OF SE1/4 TH N
					22 DEG E 298.93FT 5 67 DEG E 128.71FT S45.42FT S 17 DEG W 38.29FT S 22 DEG
					W 150FT W166.21FT TO POB LOT SIZE 39292 SQ FT OR 16450-3778 0794 2 (3)
3050320001452	18300 S DIXIE HWY	EUREKA SERVICE STATION LLC	9701 NW 89 AVE	MEDLEY, Fl. 33178	COC 26044-0410 11 2007 2 32 55 40 .686 AC M/L BEG 711FTE & 188.54FTNELY OF SW COR OF SE174 THIN 22
					DEG E 143.29FT W165FT N 22 DEG E 40FT W151.58FT S 22 DEG W 33.51FT S 67
	1				DEG E 128.71FT \$45.42FT \$ 17 DEG W 38.29FT E150FT TO POB OR 16450-3778
	10000 5 DDG 19404	CUREVA CERVICE CTATION (1.5	9701 NW 89 AVE	MEDLEY, FL 33178	0794 2 (3) COC 26044-0410 11 2007 2
3050320001453	18300 S DIXIE HWY	EUREKA SERVICE STATION (L.C.	3701 IVV 03 XVI.	, INC. 1, T. 2 33 1 7 0	32-55-40 .344 AC PT SW174 OF SE174 BEG X NWLY R/W/L SR5 & S/L N172 OF
					S1/2 OF SW1/4 OF SE1/4 NELYZ50FT TO POB CONT NELY100FT NWLY150FT
					SWLY100FT SELY150FT TO POBILOT SIZE 100,000 X 150 OR 18447-2621 1298 5
3050320001462	18200 S DIXIE HWY	18200 DIXIE LLC	6218 N FEDERAL HWY	FORT LAUDERDALE, FL 33308	COC 24476-4949 04 2006 5
	1				32 55 40 1.32 AC BEG AT A PT ON W/L SR 5 & 353.94 FTSWLY OF N/L OF N//2 OF
	1				SW1/4 OF SE1/4 CONT SWLYZOOFT TH NWLY AT RA FOR 287.32FT TO R/W FEC TH
					NELY200FT SELY287.32FT TO POB OR 15543-0438 0692 1 COC 22150-3265 03
3050320001463	18100 S DIXIE HWY	AFI NATIONAL INCOME FUND VIII LP	30 E 7 ST	ST PAUL, MN 55101	2004 5
					32. 55. 40 .34 AC BEG AT X OF NW R/W/L SR 5 & S/L OF N1/2 OF S1/2 OF SW1/4
					OF SE1/4 THINE ALG R/W/L 150FT TO POBITH CONTINE 100FT NW150FT SW100FT
2050220001400	18250 S DIXIE HWY	SONNENKLAR LTD PARTNERSHIP	2390 NW 107 AVE	MIAMI, FL. 33172-2103	SE150FT TO POBILOT SIZE 100.000 X 150 OR 18746-0515 THRU 518 0899 5
3030320001490	18230 S DIAIF. HWT	SOMMENCIAR ETD PARTNERS III	2030144 107 AVE		32 55 40 .47 AC BEG AT X OF HMSTD AVE & S/L OF NW174 SW1/4 SE1/4 W ALG
					S/L 100FT NE150FT E100FT TO W/L HMSTD AVE SW150FT TO POBILOT SIZE
3050320001510		CONSTANCE GILBERT &JAMES ROLLIE JR	3348 WILLIAMS AVE	MIAMI, FL 33133-5834	150.000 X 95 OR 9536 651 COC 22072-4147 02 2004 4
					32 55 40 10 AC 100FT FEC R/W ACROSS SEC FORMERLY FEC RR/COMPTROLLER/
	j				DOT OR 13936-2071 0688 3 OR 20119-0538 12-01 3 COR OF LOT 1 BLK 20 OF PB
	1				B-79 TH S 22 DEG W 383.19FT NELY AD 91.51FT N 27 DEG E 200FT NELY AD
3050320001520	1	MIAMI-DADE COUNTYMIAMI-DADE TRANSIT	701 NW 1 CT STE 1700	MIAMI, FL 33136-3902	82.8FT N 22 DEG E 9.91FT N 67 DEG W 25FT TO PLAT OF BLOCKS 2-3 4-5 OF MIDWAY PB 6-109 LOT 1 LESS SELY 5FT R/W BLK 2
			and Mark of Deal Co.	MIAM ID 22176 6240	LOT SIZE 40,000 X 112 OR 20258-0791 1101 1
3050320140010	18200 HOMESTEAD AVE	LOUISE BAKER	13731 VAN BUREN ST	MIAMI, FL 33176-6248	PLAT OF BLOCKS 2-3 4-5 OF MIDWAY PB 6-109 LOT 2 LESS SELY 5FT R/W BLK 2
2050220140020	10210 HOMESTAD AVE	DO IT WELL CONFERRICTION INC	10410 SW 182 ST	MIAMI, FL 33157-5210	LOT SIZE 40.000 X 95 COC 24686-3006 01 2006 4
3050320140020	18210 HOMESTEAD AVE	DO IT WELL CONSTRUCTION INC	1041031110231		PLAT OF BLOCKS 2-3-4-5 OF MIDWAY PB 6-109 LOT 3 LESS SELY SET R/W BLK 2
3050320140030	18214 HOMESTEAD AVE	OTIS ARMSTRONG JR	18214 HOMESTEAD AVE	MIAMI, FL 33157-5532	I OT SIZE 40,000 X 78 OR 16579-1197 1094 4
5050520110050					PLAT OF BLOCKS 2-3-4-5 OF MIDWAY PB 6-109 LOT 4 LESS SELY 5 FT BLK 2 LOT
3050320140040	18216 SW 102 AVE	ELIZABETH A CRYERKAREN CRYER DOUTHIT	3701 BAHAMA DR	MIRAMAR, FL 33023	SIZE 40.000 X 160
					PLAT OF BLOCKS 2-3-4-5 OF MIDWAY PB 6-109 LOT 5 LESS SELY 5FT R/W BLK Z
3050320140050	18222 HOMESTEAD AVE	A M A DEVELOPMENT GROUP LLC	20900 NE 30 AVE	AVENTURA, FL 33180	LOT SIZE 40.000 X 141 COC 26122-1504 12 2007 4 PLAT OF BLOCKS 2-3-4-5 OF MIDWAY PB 6-109 LOT 6 LESS SELY SET R/W BLK 2
	- D	A LA A DESCRIPTION CROSSES LLC	20000 NE 20 AVE	AVENTURA, FL 33180	LOT SIZE 40.000 X 128 OR 13724-1867 0688 3 COC 26122-1506 12 2007 6
3050320140060	18234 HOMESTEAD AVE	A M A DEVELOPMENT GROUP LLC	20900 NE 30 AVE	AVENTORA, FL 33100	PLAT OF BLOCKS 2-3-4-5 OF MIDWAY PB 6-109 LOT 7 LESS SELY 5FT R/W BLK 2
2050220140070		A M A DEVELOPMENT GROUP LLC	20900 NE 30 AVE	AVENTURA, FL 33180	LOT SIZE 30.000 X 113 COC 26135-3568 12 2007 6
3050320140070		A MAXIMUM PLET GROWN ITO	2000012 007112		TLAT OF BLOCKS 2-3-4-5 OF MIDWAY PB 6-109 LOT 8 LESS SELY SET R/W BLK 2
3050320140080		A M A DEVELOPMENT GROUP LLC	20900 NE 30 AVE	AVENTURA, FL 33180	LOT SIZE 30.000 X 100 COC 26135-3568 12 2007 6
00000000					PLAT OF BLOCKS 2-3-4-5 OF MIDWAY PB 6-109 LOT 9 BLK 2 LOT SIZE 40.000 X
					100 OR 16405-5182 1293 4 OR 16405-5183 1293 4 OR 16405-5183 0594 4 COC
3050320140090	18215 SW 102 AVE	MOSES WORD &W SARAH	18215 SW 102 AVE	MIAMI, FL 33157-5218	25607-4653 04 2007 5
					23 55 40 PB 6-109 PLAT OF BLOCKS 2-3-4-5 OF MIDWAY LOT 10 BLK 2 LOT SIZE
3050320140100	18211 SW 102 AVE	KARLA J CAREY	776 THIGPEN TRL	DOERUN, GA 31744	40.000 X 100 QR 19775-2447 0198 1 PLAT OF BLOCKS 2-3-4-5 OF MIDWAY PB 6-109 LOTS 7 & 8 BLK 3 LOT SIZE 60.600
		DESCRIPTION OF SHE ADOC PARTIES	19700 5W 102 AVE	MIAMI E 221E7 E21D	X 100 OR 14424-2777 0190 4
3050320140170	18290 SW 102 AVE	BIBLEWAY CH OF THE APOS FAITH INC	18Z90 SW 102 AVE	MIAMI, FL 33157-5219	MIDWAY PB 3-177 LOTS 1-2-3-26-27 & 28 LESS SELY5FT OF S49.51FT OF LOT 2 &
105027015020	10300 CH 103 CT	C & A CREDIT FUNDING CORD	140 NE 2 AVE	MIAMI, FL 33132	SELYSFT OF LOT 3 FOR R/W LOT SIZE 28904 SQ FT
3050320150030	10200 SW 183 ST	C & A CREDIT FUNDING CORP	THORECARE	, mail, 11, 00 102	32 55 40 MIDWAY PB 3-177 LOT 4 LESS ELY SET & LOT 5 LESS ELY SET & S15FT
3050320150040	18334 HOMESTEAD AVE	EVERET P WATSON &W JULIE B	12441 SW 194 ST	MIAMI, FL 33177-6547	FOR R/W OR 16574-1327 1094 6
5530350130040	18334 HOMESTEAD AVE				32 55 40 MIDWAY PB 3-177 LOT 6 LOT SIZE 40.000 X 145 OR 20616-0571
3050320150050	10203 SW 184 ST	EVERET WATSON &W JULIE	7741 SW 184 TERR	MIAMI, FL 33157-7464	082002 1
	10215 SW 184 ST	EMMA JEAN MATHIS BOUIE	10295 SW 182 ST	MIAMI, FL 33157	MIDWAY PB 3-177 LOT 7 LESS S15FT LOT SIZE 40 X 130
					22 FE 40 LOT 0 LEGG CASET LOT CUE 40 V 120 LOT CUE 40 000 V 145 750 20550
	10219 SW 184 ST	EMMA JANE BOUIE	10295 SW 182 ST	MIAMI, FL 33157-5248	32 55 40 LOT 8 LESS S15FT LOT SIZE 40 X 130 LOT SIZE 40.000 X 145 75R 29550 32 55 40 MIDWAY PB 3-177 LOT 9 LESS S15FT LOT SIZE 40 X 130
	10221 SW 184 ST	MIAMI DADE COUNTYISD RE MGMT	111 NW 1 ST STE 2460	MIAMI, FL 33128 MIAMI, FL 33135	MIDWAY PB 3-177 LOT 25 LOT SIZE 40.000 X 145 OR 16771-0418 0395 3
3050320150220		CAZO CONSTRUCTION CORP	3461 SW 8 ST	MIAMI, FL 33133	1.565 AC M/I. TENDRICH TRACT PB 99-40 TRACT A LOT SIZE IRREGULAR OR 11638-
2050220240010	19240 S DIVIE LIMV	CLINTON & EISENHOWER LLC	19370 COLLINS AVE CU1	SUUNY ISLES BEACH, FL 33160	78 1182 5
3030320340010	18240 S DIXIE HWY	CERATION & EISENHOWER LLC	10010 COLLING AVE COT	John John Strick I to 30 100	BLUMENFELD SUB PB 106-81 TRACT A LESS SLY33.52FT LOT SIZE 50.000 X 160 OR
3050320420010	18190 S DIXIE HWY	S J M PERRINE LLC	7425 BROOKSTONE CIRCLE	FLOWERY BRANCH, GA 30542	15484-2885 0492 5 COC 23851-0485 04 2005 4
JUJUJE0420010	TO TO STREET THE				BLUMENFELD PB 106-81 SLY 33.52 OF TRACT A LOT SIZE 33.520 X160 OR 12911-
3050320420020	1	JAMES H MULHOLLAND	18210 S DIXIE HWY	MIAMI, FL 33157-5525	2206 0486 2

Attachment "C" (page 6 of 21 ANDREW PERRINE SUB PB 157-49 T-19769 TRACT A LOT SIZE 4.08 AC M/L FAU 30-5032-011-0010 THRU 0590 701 NW 1 CT 14TH FLOOR MIAMI, FL 33136 3050320610010 18055 HOMESTEAD AVE MIAMI-DADE COUNTYOCED ANDREW PERRINE SUB PB 157-49 T-19769 TRACT B LOT SIZE 5.46 AC M/L FAU 30-5032-011-0010 THRU 0590 701 NW 1 CT 14TH FLOOR MIAMI, FL 33136 3050320610020 18255 HOMESTEAD AVE MIAMI-DADE COUNTYOCED BUSY BEE SOUTH PB 170-094 PORT OF TR A BEG MOST SELY COR OF TR A TH N 24 DEG E 135FT N 65 DEG W 235FT S 24 DEG W 135FT S 65 DEG E 235FT TO POB LOT ISABEL R MULHOLLAND TR &GARY V SMITH TR & SIZE 31725 SQ FT M/L FAU 30 5032 077 0010 14621 SW 65 AVE MIAMI, FL 33158-1821 3050320770010 18210 S DIXIE HWY SOUTH DADE BUSY BEE SOUTH PB 170-094 PORT OF TR A BEG MOST SLY COR OF TR A THIN 65 DEG W 137,22FT N 24 DEG E 418,22FT S 65 DEG E 52,32FT S 24 DEG W 135FT S 65 DEG E 75FT S 24 DEG W 83.52FT S 65 DEG E 10FT S 24 DEG W 2.00FT FOR POB ISABEL R MULHOLLAND TR &GARY V SMITH TR & LOT SIZE 45110 SQ FT M/L FAU 30 503 14621 SW 65 AVE MIAMI, FL 33158 SOUTH DADE 3050320770020 5 56 40 1.58 AC SUB OF PB 1-4 PORT OF LOT 4 DESCREG 54.67FTNELY OF X OF C/L QUAIL ROOST DR & NWLY R/W/L ST RD #5 CONT NELY 240.47FT N 69 DEG W 237.14FT SWLY ALG SELY R/W/L FEC RR 353.68FT E236.78FT NELY AD 30.11FT TALWAG INVESTMENTS LIMITED% WALGREEN CO MS # TO POB FT TO POB LOT SIZE 61083 SQ FT O DEERFIFLD, IL 60015 104 WILMOT RD 1435 3060050010070 18590 S DIXIE HWY 5 56 40 .713 AC M/L SUB OF PB 1-4 PORT OF LOT 4 DESC BEG 295.24FTNELY OF X R/W/L SR 5 & C/L QUAIL ROOST DR ALG NWLY/L OF SR 5 CONT NELY130FT W237.14FT SWLY130FT E237.14FT TO POB LOT SIZE 30829 SQ FT OR 21229 0388 042003 1 2900 W 84 ST HIALEAH, FL 33018 3060050010071 18494 S FEDERAL HWY OAKLAND PARK ESTATES LLC 5 56 40.832 AC SUB OF PB 1-4 BEG NW COR OF NET/4 OF SEC TH N 87 DEG E 201.31FT SWLY AD 137.97FT S 30 DEG W 200FT SWLY AD 69.38FT N 00 DEG W 347.84FT TO POB & BEG 339.47FTS OF NE COR OF NW1/4 OF SEC CONT S OO DEG E 8,37FT SWLY AD 83,12FT N 22 DEG E 90,73F 701 NW 1 CT STE 1700 MIAMI, FL 33136 3060050010090 MIAMI DADE COUNTYMIAMI DADE TRANSIT DEPT 5 56 40 1.217 AC SUB OF PB 1-4 BEG AT X OF N/L SEC 5 & WLY R/W/L OF US #1 TH SWLY83.09FT FOR POB CONT SWLY ALG SD WLY R/W/L OF US #1 233.92FT TH IN 68 DEG 28 MIN 35 SEC W FOR 237.51FT TO ELY R/W/L OF FEC RR TH NELY ALG SD R/W/L 177.02FT TH E ALG A LINE 40 JEANNE BARBER GODWIN TRS 3109 GRANDE AVE #345 MIAMI, FL 33133 3060050010100 18400 S DIXIE HWY 5 56 40 T.29 AC SUB OF PB 1-4 FROM AN IRON PIPE 25'N OF C/L OF PETERS ROAD & W/L OF FEDERAL HWY R/W NE'LY 395.2FT TO POB NE'LY 236.42FT NW'LY AT ANGLE OF 86 DEG 44 MIN W237.5 SWLY ALG R/W/L OF FEC RAILROAD 239.93FT SELY 237.9' TO POB BEING PART OF LOT 4 MIAMI, FL. 33157-6816 3060050010130 | 18430 S DIXIE HWY 18430 S DIXIE HWY FRIEDMAN-MARCUS GARNET PTNR 5 56 40 2.88 AC SUB OF PB T-4 LOT'S LYING WLY OF HOMESTEAD AVE N OF INGRAHAM HWAY EXCEPTING N300FT LESS BEG SW COR OF LOT 5 TH N35FT E126.44FT NELY A/D 29.02FT N 22 DEG E 71.30FT SELY A/D 50FT SW10G.221FT W133.27FT TO POB FOR R/W COC 23452-1833 06/05 234 MIAMI DADE COUNTYPUBLIC HOUSING & COMMUNITY 701 NW 15T CT 16TH FLOOR MIAMI, FL 33136 3060050010140 5 56 40 .84 AC SUB OF PB 1 4 \$50FT OF N250FT & \$50FT OF N200FT LESS W100FT LOT 5 W OF HOMESTEAD AVE OR 19579-4701-08 032001 4 (27) MIAMI, FL 33157-5045 18271 SW 109 AVE 3060050010150 18422 HOMESTEAD AVE Eureka 184 ll.C 5-56 40 .030 SUB OF PB 1-4 E129FT AS MEASURED ALG N/L OF N50FT OF LOT 5 LYG W OF HMSTD AVEILESS N35FT FOR R/W LOT SIZE IRREGULAR OR 9395 531 EURFKA 184 LLC 1450 MADRUGA AVE 209 CORAL GABLES, Fl. 33146 3060050010170 10216 EUREKA DR 5 56 40 .028 AC SUB OF PB 1-4 BEG 129FTW OF X OF W R/W/L HMSTD AVE EXT & N/L LOT 5 S50FT W100FT N50FT E100FT TO POB LESS BEG 170FT M/L W OF X OF W R/W/L HMSTD AVE EXT & N/L LOT 5 SSOFT W10FT N50FT E10FT TO POB LESS N35.01FT FOR R/W OR 18048-3063-0498-3 1450 MADRUGA AVE 209 CORAL GABLES, FL 33146 3060050010180 Eureka 184 l.L.C 5 56 40 .47 AC SUB OF PB 1-4 SSOFT OF N150FT LOT \$ LESS E100FT OF W250FT W OF CO RD OR 16053-2308 0993 1 CORAL GABLES, FL 33146 3060050010250 18412 HOMESTEAD AVE EUREKA 184 LLC 1450 MADRUGA AVE 209 5-56-40 .167 AC M/L SUB OF PR 1-4 F150FT OF S50FT OF N100FT OF LOT 5 LYG W OF HMSTD AVE LESS BEG 55.03FTS OF N/L LOT 5 & W/L OF HMSTD AVE W9.24FT SELY ALG A/D 21.10FT TO A PT ON W/L OF HMSTD AVE NELY 22.5FT TO POB 18408 HOMESTEAD AVE MIAMI, FL 33157-6820 3060050010260 18408 HOMESTFAD AVE GEORGIA BELLE THOMPSON (EST OF) 5 56 40 .112AC SUB OF PB 1-4 ETOOFT OF W323FT OF \$50FT OF N100FT OF LOT IS & 10FT X 15FT STRIP DESC BEG 170FT M/L W OF X OF W RWL HMSTD AVE EXT & 35FT S OF N/L LOT 5 S15FT W10FT N15FT E10FT TO POB OR 16094-2468 1093 1 CURAL GABLES, FL 33146 3060050010270 10208 EUREKA DR EUREKA 184 LLC 1450 MADRUGA AVE 209 5-56-40 2.02 AC M/L SUB OF PB 1-4 PARC 1 AKA PT OF LOT 5 LYG BETW FEC R/R & HOMESTEAD AVE EXT OF ING HWY LESS N542.87FT AS MEAS ALG W/L OF PROPERTY LOT SIZE 87692 SQ FT OR 17798-4158 0997 3 COC 26487-2339 07 2008 4 MIAMS DADE COUNTYPUBLIC HOUSING & COMMUNITY 1701 NW 1 CT 16TH FLOOR MIAMI, FL 33136 3060050010290 10235 SW 186 ST 5 56 40 2.34 AC M/L SUB OF PB 1-4 BEG 35FT S OF NE COR LOT 5 TH S303.78FT SWLY ALG NWLY R/W FEC 285.10FT N 65 DEG W249.98FT NELY488.33FT N 55 DEG E26.96FT E127.95FT TO POBILESS SWLY 76.60FT OF LOT 5 LOT SIZE 102081 SQ FT OR 18575-1003 1197 6 COC 23452-18 MIAMI, FL 33136 18411 HOMESTEAD AVE MIAMI DADE COUNTYMIAMI DADE TRANSIT DEPT 701 NW 1 CT SIE 1700 3060050010291 5 56 40 .44 AC M/I. SUB OF PB 1-4 BEG 35FT S OF NE COR LOT 5 TH \$303.78FT SWLY ALG NWLY R/W FEC 208.50 FOR POB TH SWLY 76.60FT N 65 DEG W 249,98FT NELY 76,60FT N 89 DEG E 249,98FT TO POBILOT SIZE 19148 SQ FT FAU MIAMI DADE COUNTYPUBLIC HOUSING AND 30 6005 001 0291 701 NW 1ST CT 16 FLOOR MIAMI, FL 33136 3060050010292 COMMUNITY 5 56 40 .35 AC SUB OF PB 1-4 \$50FT OF N300FT OF LOT 5 LESS W100FT OR 19579-4701-08 032001 4 (27) CORAL GABLES, FL 33146 EUREKA 184 LL.C 1450 MADRUGA AVE 209 3060050010320 18440 HOMESTEAD AVE 5 56 40 10.24 AC SUB OF PB 1-4 100FT FEC R/W ACROSS SEC FORMERLY FEC RR/COMPTROLLER/ DOT OR 13936-2071 0688 3 OR 20110-0538 1201 3 MIAMI, FL 33136-3902 MIAMI-DADE COUNTYMIAMI-DADE TRANSIT 701 NW 1 CT STE 1700 3060050010451 5 56 40 5.79 AC M/L POINT WEST PB 96-25 TR A LESS BEG SE COR THIN 67 DEG W450.44FT TO SW COR TH N217.60FT S 67 DEG E536.07FT TH S 22 DEG W200FT TO POBILOT SIZE 252007 SQ FT OR 19016-2849 0300 1 Miami, FL 33157-1884 15715 S Dixie Hwy Ste 414 3060050180010 10200 SW 186 ST FRENCHTEX INC

ttachment "C" (page 7 of 21) OUASAR TRACT PB 141-63 T-17798 TR A LOT SIZE .93 AC M/L F/A/U 30-6005-001-0093 OR 15546-0132 1291 5 9771 WAYNE AVE PERRINE, FL 33157-5540 3060050760010 |10160 SW 184 ST QUASAR COMMUNICATIONS INC BAILEY PARK PB 147-71 T-18317 TRACT A LOT SIZE 35271 SQ FT M/L F/A/U 30-6005-001-0092 OR 16989-2818 1195 1 MIAMI, FL 33176-4128 HAROLD E RILEY &W ROCIO 11745 SW 102 AVE 3060050820010 10195 SW 186 ST MORNINGSIDE ACRES PB 46-7 LOT 1 BLK 3 LOT SIZE 120,000 X 128 OR 17306-ALPHONSE F MASSO & JOCELYN R KELLOW 3857 0796 4 F/A/U 30-5032-007-0250 15501 SW 88 AVE MIAMI, FL 33157-2017 18131 SW 98 AVENUE RD (TRUSTEES) 3350320070250 32 55 40 MORNINGSIDE ACRES PB 46-7 LOTS 2 & 3 BLK 3 LOT SIZE 26084 SQ FT OR 19648-0060 03 2001 5 F/A/U 30-5032-007-0270 COC 24497-0821 04 2006 1401 BAY RD #310 MIAMI BEACH, FL 33139 3350320070270 9785 SW 181 TER MORNINGSIDE APARTMENTS LLC MORNINGSIDE ACRES PB 46-7 LOT 4 BLK 3 LOT SIZE 15200 SQUARE FEET OR 19784 2355 0701 4 F/A/U 30-5032-007-0280 MIAMI, FL 33157-7268 3350320070280 9740 WAYNE AVE ANGELA H RUSSELL 18433 SW 87 PL 32: 55: 40 MORNINGSIDE ACRES PB 46-7 LOT 1 & \$1/2 OF LOT 14 BLK 4 LOT SIZE. 100.000 X 125 OR 19144-4136 032000 1 F/A/U 30-5032-007-0310 9799 SW 182 STREET LLC 9500 THANKSGIVING DR CUTLER BAY, FL 33157 3350320070310 | 9799 SW 182 ST MORNINGSIDE ACRES PB 46-7 LOT 2 BLK 4 LOT SIZE 96.800 X 125 OR 13008-2889 0886 1 F/A/U 30-5032-007-0320 9755 SW 182 ST PERRINE, FL 33157-5515 CHARLES PRESTON NESS 3350320070320 9755 SW 182 ST 32 55 40 MORNINGSIDE ACRES PB 46-7 LOT 3 BLK 4 LOT SIZE 96.810 X 125 F/A/U 30-5032-007-0330 COC 25674-0964 05 2007 4 PALMETTO BAY, FL 33158 13800 SW \$2 AVE 9745SW182ST LLC 3350320070330 9745 SW 182 ST MORNINGSIDE ACRES PB 46-7 LOT 4 BLK 4 LOT SIZE 96.810 X 125 F/A/U 30-5032-HOMESTEAD, FL 33032 007-0340 COC 23093-0136 02 2005 5 27340 S DIXIE HWY CHARLES NESS 3350320070340 9735 SW 182 ST MORNINGSIDE ACRES PR 46-7 LOT 5 BLK 4 LOT SIZE 96.810 X 125 OR 16201-1630 1193 1 F/A/U 30-5032-007-0350 COC 21938-4381 12 2003 1 MIAMI, FL 33157-5515 MEHDI AJABSHIR 9725 SW 182 ST 3350320070350 | 9725 SW 182 ST MORNINGSIDE ACRES PB 46-7 LOT 6 & S1/2 OF LOT / BLK 4 LOT SIZE 100.000 X 125 F/A/U 30-5032-007-0360 OR 21077-1902 0103 6 18140 SW 97 AVE MIAMI, FL 33137 3350320070360 18140 SW 97 AVE 18140 (1.C 32 55 40 MORNINGSIDE ACRES PB 46-7 LOT 8 & N1/2 OF LOT 7 BLK 4 LOT SIZE 100.000 X 125 OR 16737-2316 0395 5 F/A/U 30-5032-007-0370 MIAMI, FL 33177 3350320070370 18100 SW 97 AVE GUERRERO INVESTMENT GROUP LLC 13727 SW 152 ST #233 32 55 40 MORNINGSIDE ACRES PB 46-7 LOT 9 BLK 4 LOT SIZE 96.070 X 125 OR 20661-4434 092002 1 F/A/U 30-5032-007-0380 MIAMI, FL 33157-5513 9720 SW 181 TERR 3350320070380 9720 SW 181 TER AURA KETTLE 32 55 40 MORNINGSIDE ACRES PB 46-7 LOT 10 & E15FT LOT 11 BLK 4 LOT SIZE 111.240 X 125 OR 17050-0972 1295 1 F/A/U 30-5032-007-0390 COC 25747 2431 05 2007 4 NARANJA, FL 33032-8711 3350320070390 9740 SW 181 TER CHARLES PINESS &SCOTT NESS 27340 S DIXIE HWY 32 55 40 MORNINGSIDE ACRES PB 46-7 LOT 11 LESS E15FT & E15FT LOT 12 BLK 4 LOT SIZE 96.070 X 125 OR 19907-0622 092001 1 F/A/U 30-5032-007-0400 PALMETTO BAY, FL 33157 7500 SW 173 ST CHARLES P NESS 3350320070400 | 9750 SW 181 TER 32 55 40 MORNINGSIDE ACRES PB 46-7 LOT 12 LESS ETSET & E15FT LOT 13 & E15FT OF N1/2 LOT 14 BLK 4 OR 12481-333 0485 1 LOT SIZE 96.080 X 125 OR 20249-3210 022002 6 F/A/U 30-5032-007-0410 OR 23014-0420 102004 6 COD 25403-2805/26155-1006 0207 5 HOMESTEAD, FL 33092 PO BOX 925030 NADINE GILLES 3350320070410 9760 SW 181 TER 32 55 40 MORNINGSIDE ACRES PB 46-7 LOT 13 LESS E15FT & N1/2 OF LOT 14 LESS E15FT BLK 4 LOT SIZE 85.000 X 125 OR 17141-3304 0396 1 F/A/U 30-5032 007-0420 9500 THANKSGIVING DR CUTLER BAY, FL 33157 3350320070420 9780 SW 181 TER 9780 SW 181 TERRACE LLC 32 55 40 MORNINGSIDE ACRES PB 46-7 LOT 1 & WZZET LOT 2 LESS N41.7FT BLK 5 LOT SIZE 83.300 X 122 OR 19107-1215 052000 1 F/A/U 30-5032-007-0430 COC 21857-1275 11 2003 1 MIAMI, FL 33157-5505 CARLOS ROSELL 18245 SW 98 AVE 3350320070430 | 18245 SW 98 AVE MORNINGSIDE ACRES PB 46-7 LOT 2 LESS W22FT & W11FT LOT 3 BLK 5 LOT SIZE 85.800 X 125 OR 18841-1371 1099 1 F/A/U 30-5032-007-0440 COC 21994-0078 01 2004 1 7500 SW 173 STREET PALMETTO BAY, FL 33157 3350320070440 9759 SW 183 5T CHARLES P NESS 32.55 40 MORNINGSIDE ACRES PB 46-7 W22FT OF N41.7FT LOT 2. & W22FT OF S41.7FT LOT 12 & ALL LOT 14 BLK 5 LOT SIZE 83.400 X 12Z OR 20654-3936 PALMETTO BAY, FL 33157-5505 | 082002 4 F/A/U 30-5032-007-0450 18201 SW 98 AVE 3350320070450 | 18225 SW 98 AVE STEPHEN A KREISHER 32 55 40 MORNINGSIDE ACRES PB 46 7 LOT 3 LESS WITHT HLK 5 LOT SIZE 85.810 X 125 OR 16456-3595 0794 1 F/A/U 30-5032-007-0460 COC 26027-2609 10 DHANA MOORE &W CLAIRE MOORE& CYRIL MOORE 2007 5 MIAMI, FL 33157-5517 3350320070460 9747 SW 183 ST JTRS. 9747 SW 183 ST 32 55 40 MORNINGSIDE ACRES PB 46-7 LOT 4 BLK 5 LOT SIZE 10726 SQ FT FAU 30 5032 007 0470 OR 25749 3093 94 05 2007 01 9731 SW 183 ST MIAMI, FL 33157-\$517 3350320070470 9731 SW 183 ST Maria j llerena molina MORNINGSIDE ACRES PB 46-7 ETTET LOT 4 & LOT 5 LESS EZZET BLK 5 LOT SIZE 85.810 X 125 OR 16335-2038 0394 1 F/A/U 30-5032-007-0480 27340 S DIXIE HWY NARANJA, FL 33032-8211 ELLIOTT LEE NESS & CHARLES P NESS 3350320070480 9725 SW 183 ST MORNINGSIDE ACRES PR 46-7 LOT 6 & S83FT OF E22FT OF LOT 5 BLK 5 LOT SIZE 83.300 X 122 F/A/U 30-5032-007 0490 OR 21115-1459 022003 1 COC 23586-PALMETTO BAY, FL 33157 0309 07 2005 1 7500 SW 173 ST CHARLES PINESSELLIOTT LINESS 3350320070490 | 18240 SW 97 AVE MORNINGSIDE ACRES PB 46-7 LOT 7 & N41,7FT OF E22FT LOT 5 & S41,7FT OF E22FT LOT 9 BLK 5 LOT SIZE 83.400 X 122 OR 19894-4071 0801 5 F/A/U 30-5032-007-0500 MIAMI, FL 33170-7107 14350 SW 232 ST JAMES V & ANGELICA ATKINSON (TRS) 3350320070500 18220 SW 97 AVE MORNINGSIDE ACRES PB 46-7 LOT 8 & N83FT OF EZZFT OF LOT 9 BLK 5 LOT SIZE 83.300 X 125 OR 18166-4591 0698 1 F/A/U 30 5032-007-0510 COC 24345-MIAMI, FL 33157-7317 3268 03 2006 1 3350320070510 18200 SW 97 AVE JUAN P DUARTE &WCLAUDIA P ARROYAVE OBRIEN 8350 SW 184 ST MORNINGSIDE ACRES PB 46-7 LOT 9 LESS E22FT & E11FT LOT 10 BLK 5 LOT SIZE 85.470 X 125 OR 14511-1800 0490 1 F/A/U 30-5032-007-0520 CHARLES P NESSDONNA GLAZEBROOK NESS MIAMI, FL 33157 7500 SW 173 ST 3350320070520 9720 SW 182 ST MORNINGSIDE ACRES PB 46-7 LOT TO LESS ETTET BLK 5 LOT SIZE 85.630 X 125 F/A/U 30-5032-007-0530 OR 20765-2989 102002 4 COC 24173-3349 08 2005 5 FAU 33 5032 007 0470 MIAMI, FL 33157-5517 3350320070530 9730 SW 182 ST MARIA J LLERENA MOLINA 9731 SW 183 ST 32:55:40 MORNINGSIDE ACRES PH:46-7 LOT 11 LESS WITHT BLK 5 LOT SIZE 85.630 X 125 OR 10547-2150 1079 6 F/A/U 30-5032-007-0540 PERRINE, FL 33157-5516 JEFFERY C OUSLEY 9748 SW 182 ST 3350320070540 9748 SW 182 ST MORNINGSIDE ACRES PB 46-7 W11FT LOT 11 & LOT 12 LESS W22FT BLK 5 LOT SIZE 85.470 X 125 OR 15761-5419 1292 1 F/A/U 30-5032-007-0550 9760 SW 182 ST MIAMI, FL 33157-5516 3350320070550 9760 SW 182 ST JEFFREY C OUSLEY

Attachment "C" (page 8 of 21)

				:	MORNINGSIDE ACRES PB 46-7 W22FT LOT 12 LESS \$41.7FT & ALL LOT 13 BLK 5
3350320070560	18201 SW 98 AVE	STEPHEN A KREISHER	18201 SW 98 AVE	PALMETTO BAY, FL 33157-5505	LOT SIZE 83.300 X 122 OR 11036-1579 0381 1 F/A/U 30-5032-007-0560
					MORNINGSIDE ACRES PB 46-7 LOT 1 & LOT 2 LESS N41.7FT OF W22FT & W11FT
3350320070570	9765 CW 184 CT	JULES G MINKES &W LINDA	9765 \$W 184 \$T	MIAMI, FL 33157-6932	LOT 3 BLK 6 LOT SIZE 21657 SQ FT OR 20734-4519 0902 4 (2) F/A/U 30-5032- 007-0570
3330320070370	310331110431	JOLLS & PHINCES CAP LINDS	3703 311 104 31	(10010101010101010101010101010101010101	32 55 40 MORNINGSIDE ACRES PB 46-7 LOT 3 LESS WITHT & LOT 4 LESS ETIFT &
					LOT 10 LESS E11FT & LOT 11 LESS W11FT BLK 6 LOT SIZE 43017 SQ FT M/L FAU
3350320070590	9745 SW 184 ST	EUREKA DRIVE HOLDINGS INC	14150 SW 119 AVE	MIAMI, FL 33186-6012	30 5032 007 0590 32 55 40 MORNINGSIDE ACRES PB 46-7 E11FT LOT 4 & LOT 5 LESS E22FT BLK 6
3350320070610	9725 SW 184 ST	CLAIRE MESSAM WEBB	11900 SW 199 ST	MIAMI, FL. 33177-4308	LOT SIZE 86.100 X 125 OR 17622: 4905 0497 1 F/A/U 30-5032-007-0610
					MORNINGSIDE ACRES PB 46-7 LOT 6 & E 22 FT LOT 5 BLK 6 LOT SIZE 83.300 X 122
3350320070620	18330 SW 97 AVE	EDWARD P MACDOUGALL &W BARBARA	7955 SW 201 TERR	MIAMI, FL 33189-2117	F/A/U 30-5032-007-0620 OR 20773-3572 1002 1 MORNINGSIDE ACRES PR 46-7 E22FT OF N41.7FT LOT 5 & ALL LOT 7 & E22FT OF
					IS41.7FT LOT 9 BLK 6 LOT SIZE 83,400 X 122 OR 18048-3905 0398 1 F/A/U 30-
3350320070630	18320 SW 97 AVE	EDWARD P MACDOUGALL	18320 SW 97 AVE	MIAMI, FL 33157-5503	5032-007-0630
					32 55 40 MORNINGSIDE ACRES PB 46-7 W22FT LOT 12 LESS 541.7FT & ALL LOT 13
2250220070540	10201 CW 00 AVE	CUCTAVO A ME IDO CR	10201 FW DO AVE	PALMETTO BAY, FL 33157-5507	BLK 6 LOT SIZE 83.300 X 122 OR 19695-0337 062001 4 F/A/U 30-5032-007- 0640 COC 23193-2725 03 2005 1
3350320070640	10301 2M 30 AVE	GUSTAVO A MEJIDO SR	18301 SW 98 AVE	PALMETTO BAT, FL 33137-3307	MORNINGSIDE ACRES PB 46-7 LOT 8 & E22FT LOT 9 LESS S41.7FT BLK 6 LOT SIZE
					83.300 X 122 F/A/U 30-5032-007-0650 OR 20797-3725 112002 1 COC 24030-
3350320070650	9700 SW 183 ST	MASTERS HOMES LLC	4342 SW 145 AVE	MIAMI, FL 33175	2431 11 2005 1
					MORNINGSIDE ACRES PB 46-7 LOT 9 LESS E22FT & E11FT LOT 10 BLK 6 LOT SIZE 86,030 X 125 OR 18883-1557 1199 1 F/A/U 30-5032-007-0660 COC 25731-
3350320070660	9720 SW 183 ST	MASTERS HOMES LLC	4342 SW 145 AVE	MIAMI, FL 33175	1480 05 2007 1
					MORNINGSIDE ACRES PB 46-7 W11F1 LOT 11 & LOT 12 LESS W22FT BLK 6 LOT SIZE
					85.870 X 125 OR 19982-3496 102001 1 F/A/U 30-5032-007-0690 COC 23180-
3350320070690	9740 SW 183 ST	JULES G MINKESLINDA MINKES	11760 SW 72 PL	PINECREST, FL 33156	3799 03 2005 1 MORNINGSIDE ACRES PB 46-7 W22FT OF N41.7FT LOT 2 & W22FT OF S41.7FT LOT
					12 & ALL LOT 14 BLK 6 LOT SIZE 83.400 X 122 OR 20734-4519 0902 4 (2) F/A/U
3350320070700		JULES G MINKES &W LINDA	9765 SW 184 ST	MIAMI, FL 33157-6932	30-5032-007-0700
			DD DDV 00 5404	MAM EL 222FF F404	MORNINGSIDE ACRES PB 46-7 LOT 1 LESS SE2.SFT BLK 7 LOT SIZE 87.500 X 120
3350320070710	9845 SW 183 ST	HERNAN LOPEZ	PO BOX 83-5481	MIAMI, FL 33255-5481	F/A/U 30-5032-007-0710 OR 20738-0412 102002 1 32-55-40 MORNINGSIDE ACRES PB 46-7 SE2.5FT LOT 1 & W85FT LOT 2 BLK 7 LOT
3350320070720	9835 SW 183 ST	HAIHE LLC	7951 SW 35 TER	MIAMI, FL 33155	SIZE 87.500 X 120 F/A/U 30-5032-007-0720 COC 23075-0738 02 2005 5
					MORNINGSIDE ACRES PB 46-7 SESFT LOT 2 & \$18.75FT LOT 10 LESS E150FT & LOT
3350320070730	9825 SW 183 ST	RICHARD MARTINEZLIDICE ESCALONA	9825 SW 183 ST	PALMETTO BAY, FL 33157	12 LESS ESOFT BLK 7 LOT SIZE 10505 SQ FT M/L F/A/U 30-5032-007-0730 MORNINGSIDE ACRES PB 46-7 LOT 3 BLK 7 LOT SIZE 91.000 X 180 OR 20515-0239
3350320070740	18201 SW 98 AVENUE RD	HAIHE LLC	7951 SW 35 TER	MIAMI, FL 33155	052002 1 F/A/U 30-5032-007-0740
					MORNINGSIDE ACRES PB 46-7 LOT 4 BLK 7 LOT SIZE 91.060 X 151 OR 13906-2362
3350320070750	18185 SW 98 AVENUE RD	VICTOR M DE JESUS JR	27840 SW 160 AVE	HOMESTEAD, FL 33031	1188 5 F/A/U 30-5032-007-0750
3350330070360	18175 SW 98 AVENUE RD	CHARLES P NESS	7500 SW 173 ST	MIAMI, FL 33175	MORNINGSIDE ACRES PB 46-7 LOT 5 BLK 7 LOT SIZE 91.000 X 131 OR 14934-127 0291 1 F/A/U 30-5032-007-0760
3330320070700	10173 3W 30 AVENUE RD	CHARLES F NESS	7300 311 173 31	100000	MORNINGSIDE ACRES PB 46-7 LOT 6 BLK 7 LOT SIZE 109.000 X 123 OR 12261-727
3350320070770	9820 SW 181 TER	CHARLES P NESS	7500 SW 173 ST	MIAMI, FL 33175	0884 4 F/A/U 30-5032-007-07/0
225022002020	0000 CW 101 TTD	CHARLES DANGS	7500 SW 173 ST	DALMETTIN DAY EL 221EZ	32: 55: 40 MORNINGSIDE ACRES PB: 46-7 LOT: 7 LESS \$18.75FT HLK: 7 LOT: SIZE 114.000 X 113 OR: 15512-1604 0492: 1 F/A/U 30-5032-007-0780
3350320070780	9800 SW 181 TER	CHARLES P NESS	7500 SW 173 ST	PALMETTO BAY, FL. 33157	32 55 40 MORNINGSIDE ACRES PB 46-7 S18.75FT LOT 7 & N56.25FT LOT 8 BLK 7
					LOT SIZE 75.000 X 141 OR 16869-1802 0795 1 F/A/U 30-5032-007-0790 COC
3350320070790	18170 SW 98 AVE	JORGE A QUINTANILLA &W ANA	18170 SW 98 AVE	MIAMI, FL 33157-5504	22959-0381 12 2004 4
3350320070800	18180 SW 98 AVE	CAPITAL HOMES LENDING LLC	18180 SW 98 AVE	MIAMI, FL 33157	32 53 40 MORNINGSIDE ACRES PB 46-7 S48.75FT LOT 8 & N26.25FT LOT 9 BLK 7 LOT SIZE 75.000 X 150 F/A/U 30-5032-007-0800 COC 26220-2590 02 2008 5
3330320070000	10 100 311 30 AVL	CAFTI AL HOMES ECHDING TEC	1010031130 AVE	INICAMA 1233131	MORNINGSIDE ACRES PB 46-7 S73.75FT LOT 9 & N1.25FT LOT 10 BLK 7 LOT SIZE
3350320070810	18200 SW 98 AVE.	SCOTT NESS&CHARLES NESS & ELLIOT NESS	18200 SW 98 AVE	MIAMI, FL 33165	75.000 X 166 F/A/U 30-5032-007-0810 COC 23974-3280 10 2005 5
					MORNINGSIDE ACRES PB 46-7 LOT 10 LESS \$18.75FT & LESS \$1.25FT BLK 7 LOT
3350320070820	18220 SW 98 AVE	REMBERTO FERIA	18220 SW 98 AVE	MIAMI, FL 33157-5506	SIZE 75.000 X 188 OR 20575-2195/26525-1580 072002 1 F/A/U 30-5032-007- 0820
333038.007.0020	10220 311 70 741	ILLING TEACH	10220 311 30 772	MIRAN, 11, 30107 3000	MORNINGSIDE ACRES PB 46 7 E75FT OF \$18.75FT LOT 10 & LOT 11 LESS W25FT
3350320070830	9801 SW 183 ST	LINDA D SNOWDENTHOMAS JAMES SNOWDEN JR	12460 SW 147 TER	MIAMI, FL 33186	BLK 7 LOT SIZE 75.000 X 139 F/A/U 30-5032-007-0830
					32:55:40 MORNINGSIDE ACRES PB 46-7 W75FT OF E150FT OF \$18.75FT LOT 10 & W25FT LOT 11 & E50FT LOT 12 BLK 7 LOT SIZE 75.000 X 139 OR 19112-4656
3350320070840	9815 SW 183 ST	SERGIO E AMADOR &W NUBIA SALGADO	9815 SW 183 ST		052000 1 F/A/U 30-5032-007-0840
					MORNINGSIDE ACRES PB 46-7 LOT 1 BLK B LOT SIZE 126.410 X 100 OR 15737-
3350320070850	9875 SW 183 ST	ERROL D JAMES &W OLIVE V	19348 SW 79 PL		5136 1292 1 F/A/U 30-5032-007-0850
3350330030960	10161 58 00 77	ANTHONY VAN SMITH &W DIANE	18161 SW 08 (**	MIAMI, FL 33157-5509	32 55 40 MORNINGSIDE ACRES PB 46-7 LOT 2 BLK 8 LOT SIZE 100,000 X 100 OR 13035-1988 0886 1 F/A/U 30-5032-007-0860
3350320070860	10101 399 30 Cl	MINITURE VAN SMILLI DAK DIMNE	18161 SW 98 CT		32: 55: 40 MORNINGSIDE ACRES PB: 46: 7 LOT 3 BLK 8 LOT SIZE 100.000 X 100 OR
3350320070870	18151 SW 98 CT	SW 98TH CT HOLDING LLCC/O LRET HOLDING LLC	169 E FLAGLER ST #PH	MIAMI, FL 33131	15010-2248 0491 6 F/A/U 30-5032-007-0870 COC 21376-1164 05 2003 1
40.500.000		O ADDIA LIPPARA GILL OUR TO THE	0121 0111 40 07	;	32 55 40 MORNINGSIDE ACRES PB 46-7 LOT 4 BLK 8 LOT SIZE 100,000 X 100 OR
3350320070880 1	18131 SW 98 CT	BARRY T MITZNER &W SHELLEY	9/21 SW 148 ST	MIAMI, FL 33176-7838	12755-729 1285 1 F/A/U 30-5032-007-0880 MORNINGSIDE ACRES PB 46-7 LOTS 5 & 6 BLK 8 LOT SIZE 225,000 X 100 OR 15727
3350320070890	18101 SW 98 CT	MADJAM LLC	13900 SW 86 CT	PALMETTO BAY, FL 33158	1663 1192 4 F/A/U 30-5032-007-0890
	A 11		1 1		MORNINGSIDE ACRES PB 46-7 LOT 7 BLK 8 LOT SIZE 125.000 X 100 OR 20204-
aacoaaooyoono k	9810 WAYNE AVE	DP REAL ESTATE HOLDINGS LLC	2700 SW 8 STREET	MIAMI, FL 33135	2180 0202 4 F/A/U 30-5032-007-0910

Attachment "C" (page 9 of 21) 32 55 40 MORNINGSIDE ACRES PB 46-7 LOT 8 BLIC LOT SIZE 100.000 X 100 OR 14554-3872 0590 1 F/A/U 30-5032-007-0920 COC 22991-Z152 11 2004 4 MIAMI, FL 33157-4839 CHARLES PINESSSCOTT EINESS 7500 SW 173 ST 3350320070920 18120 HOLCOMB AVE MORNINGSIDE ACRES PB 46-7 LOT 9 BLK 8 LOT SIZE 100.000 X 100 75R 269340 F/A/U 30-5032-007-0930 COC 21998-2475 01 2004 5 MIAMI, FL 33155 7951 SW 35 TERRACE 3350320070930 18130 HOLCOMB AVE ELIZABETH M LOPEZ MORNINGSIDE ACRES PB 46-7 LOT 10 BLK 8 LOT SIZE 100.000 X 100 OR 18014-4731 0398 4 F/A/U 30-5032-007-0940 18150 HOLCOMB AVE VICTOR M DE JESUS SR 18150 SW 98 AVE RD MIAMI, FL 33157 3350320070940 MORNINGSIDE ACRES PB 46-7 LOT 11 BLK 8 LOT SIZE 100,000 X 100 OR 13319-3083 0687 1 F/A/U 30-5032-007-0950 MIAMI, FL 33157-3622 16061 SW 86 AVE 3350320070950 18200 HOLCOMB AVE ANTHONY VAN SMITH &W DIANE MORNINGSIDE ACRES PB 46-7 LOT 12 BLK 8 LOT SIZE 126,000 X 100 OR 15737-5137 1292 1 F/A/U 30-5032-007-0960 CUTUER BAY, FL 33157 19348 SW 79 PL 3350320070960 9871 SW 183 ST ERROL D JAMES &W OLIVE V 32 55 40 MORNINGSIDE ACRES PB 46-7 LOT 1 LESS R/W & LOTS 2 & 3 & PORT OF RD LYG NE & ADJ CLOSED BY RES 9519 & ALL OF LOTS 4 & 5 & NWLY 50.5FT OF LOT 6 BLK 10 & PT OF SE1/4 OF SEC 32 55 40 DESC BEG NE COR OF LOT 1 BLK 10 PB 46-7 TH NELY145FT NWLY200FT SWL MIAMI, FL 33155 3350320071030 | 18301 S DIXIE HWY 183 PALMETTO HOLDINGS LLC 4949 SW 75 AVE 32, 55 40 MORNINGSIDE ACRES PB 46-7 FLY49.5FT LOT 6 & W34FT LOT 7 BLK 10 LOT SIZE 83,500 X 120 OR 18805-3591 0899 1 F/A/U 30-5032-007-1090 MIAMI, FL 33157-5520 STEVEN MICHAEL, SPAYD 9840 MORNINGSIDE AVE 3350320071090 9840 MORNINGSIDE AVE 32 55 40 MORNINGSIDE ACRES PB 46-7 ELY66FT LOT 7 & WLY17.5FT LOT 8 BLK 10 LOT SIZE 83.500 X 120 OR 13960-2159 1288 4 F/A/U 30-5032-007-1100 9830 SW 183 ST PERRINE, FL 33157-5520 3350320071100 9830 SW 183 ST DERRICK SHIM MORNINGSIDE ACRES PB 46-7 ELY82. SET LOT 8 & WLYT. OF LOT 9 BUX TO LOT SIZE 83.500 X 120 OR 20095-1489 122001 1 F/A/U 30-5032-007-1110 COC 22922-MIAML FL 33144 4103 12 2004 5 7072 SW 10 ST SOUTHERN 7645 LLC 3350320071110 | 9820 SW 183 ST MORNINGSIDE ACRES PB 46-7 LOT 9 LESS WLYT OFT & LESS FLY 15.5FT BLK TO LOT SIZE IRREGULAR F/A/U 30-5032-007-1120 OR 20951-3668 112002 1 COC 23503-4492 05 2005 4 MIAMI, FL 33173 3350320071120 9810 SW 183 ST FRANK HERNANDEZ 8575 SW 115 CT MORNINGSIDE ACRES PB 46-7 BEG AT NE COR LOT TO BLK TO TH WLY ALG NLY/L. LOTS 10 & 9 FOR 114.36FT TH SLY PARR TO E/L LOT 9 78.29FT TH ELY TO E/L LOT 10 TH NLY140.27FT TO POB LOT SIZE 109.280 X 147 F/A/U 30-5032-007-1121 OR 20952-0263 112002 1 COC 23503-449 MIAMI, FL 33173 SOUTH DADE DEVELOPMENT INC 9041 SW 57 TFR 3350320071121 | 18300 SW 98 AVE 32 55 40 MORNINGSIDE ACRES PE 46-7 BEG 140.27FTSE OF NE COR LOT TO BLK TO THISE TO SE COR LOT 10 THIWLY ALGIS/LLOTS 10 & 9 201.35FT THINLY PARR TO EZLILOT 9 A DIST OF 75FT THISELY TO POBILOT SIZE 13,739 SQ FT FZAZU 30-5032. 007-1122 OR 20900-2284 1102 1 MIAMI, FL 33255 SOUTH DADE DEV INC PO BOX 55-8515 3350320071122 | 18320 SW 98 AVE R PIERCE CHATHAM SUB PB 91-42 TR A & LOT 1 & S18.29FT OF LOT 2 BLK 1 LOT SIZE IRREGULAR OR 12835-1095 0186 5 F/A/U 30-5032-031-0010 MCDONALDS CORP 009/0119% MCDONALDS #01856 13349 SW 131 ST MIAMI, FL 33186 3350320310010 18295 S DIXIE HWY R PIERCE CHATHAM SUB PB 91-42 N36.71FT LOT 2 & ALL LOTS 3 THRU 7 BLK 1 F/A/U 30-5032-031-0020 OR 13934-1490 12/88 1 169 E FLAGLER STREET STE 300 MIAMI, FL 33131 18099 S DIXIE HWY Jorgar Corpdanatur Corp 3350320310020 BARNETT LINDSLEY SUB PB 117-100 TR A LOT SIZE 131997 SQ FT OR 14454-1991 0290 5 (2) F/A/U 30-5032-047-0010 300 PHILLIPI RD PO BOX 28512. COLUMBUS, OH 43228-0512 PNS STORES INC% PROPERTY TAX CONSULTANTS 3350320470010 18325 S DIXIE HWY BARNETT LINDSLEY SUB PRINT-TOO THE LESS BEG MOST NWLY COR OF THE THIS 69 DEG E 100.40FT SLY209.86FT \$ 20 DEG W80.43FT N 69 DEG W100FT N20 DEG E 80.43FT NELY209.84FT TO POB LOT SIZE 88398 SQ FT F/A/U 30-503Z-047-PALMETTO BAY, FL 33157 6934 0020 COC 26248-0564 02 2008 5 9861 SW 184 ST 3350320470020 9821 SW 184 ST EUREKA PLAZA LLC BARNETT-LINDSLEY SUB PB 117-TOO PORT OF TR B DESC BEG MOST NWLY COR OF TR B TH S 69 DEG E 100.40FT SLY209.86FT S 20 DEG W 80.43FT N69 DEG W100FT N 20 DEG E 80.43FT NELY209.84FT TO POBILOT SIZE 29029 SQ FT OR 14454-1991 0290 5 (2) F/A/U 30-5032-047-0021 300 PHILLIPI RD DEPT 10051 COLUMBUS, OH 43228 PNS STORES INC% BIG LOTS STORE INC 3350320470021 BARNETT-LINDSLEY SUB PB 117-100 TR C LOT SIZE 64894 SQ FT F/A/U 30 5032-047-0030 CHARLOTTE, NC 28255 101 N TRYON ST 3350320470030 18341 5 DIXIE HWY BARNETT BANK OF HOMESTEADC/O NC1-001-03-81 BARNETT-LINDSLEY SUB PB 117-100 TR D LOT SIZE 1684 SQ FT OR 11531-505 0882 3 F/A/U 30-5032-047-0040 MIAMI, FL 33146-1520 3350320470040 | 9885 SW 184 ST MIAMI-DADE COUNTYWATER AND SEWER 3071 SW 38 AVE FRANJO PARK SEC 1 PB 65-25 LOT 6 BLK 2 LOT SIZE 95,000 X 119 OR 17295-0772 0796 1 F/A/U 30-5033-008-0110 COC 25534-0570 03 2007 1 11111 SW 170 TER MIAMI, FL 33157 3350330080110 9635 SW 182 ST WAYNER HEW &WJOY P HEW FRANJO PARK SEC 1 PB 65-25 LOT 4 BLK 3 LOT SIZE 85,000 X 119 OR 16454-5372/25400-4319 0694 4 F/A/U 30-5033-008-0190 COC 25400-4322 01 2007 20235 HIGHLAND LAKES BLVD AVENTURA, FL. 33179 JAVIER DIAZ 3350330080190 9620 SW 182 ST FRANJO PARK SEC 1 PB 65-25 LOT 5 BLK 3 LOT SIZE 95.000 X 119 OR 15/71-3578 1292 1 F/A/U 30-5033-008-0200 MIAMI, FL 33157-5633 9630 SW 182 ST 3350330080200 |9630 SW 182 ST BARBARA J GOLOB FRANJO PARK SEC 1 PB 65-25 LOT 6 BLK 3 LOT SIZE 95.000 X 119 OR 18442-LUIS E LEMA &W MARIA D &FRANCISCO A LEMA &W 1279 0199 4 F/A/U 30 5033-008-0210 9635 SW 183 ST MIAMI, FL 33157-5634 GLORIA I 3350330080210 |9635 SW 183 ST FRANLO PARK SEC 1 PB 65-25 LOT 7 BLK 3 LOT SIZE 85.000 X 119 OR 16607-2281 1294 1 F/A/U 30-5033-008-0220 MIAMI, FL 33157-5634 ANDREW CIURO 9625 SW 183 ST 3350330080220 9625 SW 183 ST FRANJO PARK SEC 1 PB 65-25 LOT 8 BLK 3 LOT SIZE 85.000 X 119 73R-215725 F/A/U 30-5033-008-0230 COC 24266-0045 02 2006 1 PALMETTO BAY, FL 33157 9601 SW 183 ST 3350330080230 9601 SW 183 ST ANA DELLA BELLO FRANJO PARK SEC 1 PB 65-25 LOT 2 BLK 4 LOT SIZE 85.000 X 119 OR 17085-1377 0296 1 F/A/U 30-5033-008-0270 COC 24865-4266 08 2006 1 PALMETTO BAY, FL 33157 3350330080270 | 9560 SW 183 ST LUIS DE JESUS MENENDEZETELVINA M MEANA 9560 SW 183 ST FRANJO PARK SEC 1 PB 65-25 LOT 3 BLK 4 LOT SIZE 85.000 X 119 OR 16891-0721 0895 1 F/A/U 30 5033-008-0280 MIAMI, FL 33157-5635 RICHARD TORRES 9600 SW 183 ST 3350330080280 | 9600 SW 183 ST FRANJO PARK SEC 1 PB 65-25 LOT 4 BLK 4 LOT SIZE 85,000 X 119 OR 20313-1179 032002 1 F/A/U 30-5033-008-0290 13621 DEERING BAY DR APT 1004 CORAL GABLES, FL 33158 3350330080290 9620 SW 183 ST THOMASIC WYSSITRS 33 55 40 FRANJO PARK SEC 1 PB 65-25 LOT 5 BLK 4 LOT SIZE 95,000 X 119 74R-79702 F/A/U 30-5033-008-0300 9630 SW 183 ST MIAMI, FL 33157-5635 CARLOS COMAS &W MARGARITA B 3350330080300 9630 SW 183 ST

Attachment "C" (page 10 of 21)

					Attachment C (page 10 of 21)
3350330080310	9635 SW 184 ST	JOE W LONGWITH &W MYRTICE	9635 SW 184 ST	MIAMI, FL 33157-7020	33 55 40 FRANJO PARK SEC 1 PB 65-25 LOT 6 BLK 4 LOT SIZE 95.000 X 119 F/A/U 30-5033-008-0310
3350330080320	9625 SW 184 ST	ROLANDO BOCOS	9625 SW 184 ST	MIAMI, FL 33157-7020	FRANJO PÁRK SEC 1 PB 65-25 LOT 7 BLK 4 LOT SÍZE 85.000 X 119 OR 13852- 2817 1088 1 F/A/U 30-5033-008-0320
			9601 SW 184 ST	PERRINE, FL. 33157-7020	FRANJO PARK SEC 1 PB 65-25 LOT 8 BLK 4 LOT SIZE 85.000 X 119 F/A/U 30-5033- 008-0330
	9601 SW 184 ST	FARRELL M SIPPEL &W CAROL L			33 55 40 FRANJU PARK SEC 1 PB 65-25 LOT 9 BLK 4 LOT SIZE 85.000 X 119 OR
3350330080340	9555 SW 184 ST	ROSIBEL MARTINEZ SOUTH FLA WATER MANAGEMENT DISTATTN: REAL	9555 SW 184 ST	MIAMI, FL 33157-7018	16790-3838-39-40 0595 1 F/A/U 30-5033-008-0340 4 56 40 7.96 AC M/L 80FT R/W THRU W3/4 OF N1/2 OF SEC FOR C-100-B CANAL
3660040000010	19760 SW 103 CT	ESTATE MGNT SECTION	3301 GUN CLUB RD	WEST PALM BEACH, FL 33406	R/W LOT SIZE IRREGULAR F/A/U 30-6004-000-0010 4 56 40 19:75 AC SUB OF PB 1-11 LOT 8 & N290:95FT LOT 9 & THAT PT OF LOT 7
					LYG W OF LINE WHICH IS 714.5FTE OF W/L OF SEC 4 & N 290.95FT OF LOT 10 LYG
3660040010030	9525 STERLING DR	EDW A MCCARTHY-ARCHBISHOP	9401 BISC BLVD	MIAMI, FL 33138-2970	W OF LINE WHICH IS 714.5FTE OF W/L OF SEC 4 LESS W40FT & LESS N40FT OF LOT 8 FOR R/W & LESS EXT AREA OF
3660040150010	9615 SW 187 ST	OMAR SISTO	9615 SW 187 ST	MIAMI, FL 33157	BELAIRE SEC 7 PB 84-63 LOT 1 BLK 40 LOT SIZE 100.000 X 145 OR 10466-1428 0779 6 F/A/U 30-6004-015-0010
1	3013 34 107 31	00744 01010		, and the second	
3660040210500	9638 STERLING DR	WILLIAM SCOTT	9638 STERLING DR	CUTLER BAY, FL 33157	BEL AIRE SEC 13 PB 86-91 LOT 1 BLK 52 LOT SIZE 85.000 X 168 COC 23370-0736 05 2005 1 F/A/U 30 6004-/21-0500 COC 25162-2581/25342-4588 1206 4
3660040210510	9624 STERLING DR	MADELINE ILLA	9624 STERLING DR	CUTLER BAY, FL 33157	BEL AIRE SEC 13 PB 86-91 LOT 2 BLK 52 LOT SIZE 75.000 X 175 OR 12741-2190 1285 1 COC 23739-0005 08 2005 5 F/A/U 30-6004-021-0510
					BEL AIRE SEC 13 PB 86 91 LOT 3 BLK 52 LOT SIZE 75,000 X 185 OR 14182-1583
3660040210520	9618 STERLING DR	DEAN GORDONVANESSA PONS SOUTH FLA WATER MANAGEMENT DISTATTN: REAL	9618 STERLING DR	MIAMI, FL 33157	& 14135-419 0689 1 F/A/U 30-6004-021-0520 \$ 56 40 32.31 AC M/L R/W FOR C-1-N CANAL LESS THAT PORT OF C-1-N CANAL
3660050000010	: 	ESTATE MGNT SECTION	3301 GUN CLUB RD	WEST PALM BEACH, FL 33406	R/W LYG WLY OF FEC F/A/U 30-6005-000-0010 5 56 40 SUB OF PB 1-4 CENTER 342FT LOT 1 LOT SIZE 230432 SQ FT F/A/U 30-
3660050010010	18500 SW 97 AVE	TOWN OF CUTLER BAY	10720 CARIBBEAN BLVD	CUTLER BAY, FL 33189-1218	6005-001-0010 COC 25964-4432 09 2007 3
					5 56 40 .09 AC M/L SUB OF PB 1-4 BEG 235FTS & 35FTW OF NE COR OF LOT 1 W15OFT S25FT E15OFT N25FT TO POB LOT SIZE 25.000 X 150 OR 12129-600
3660050010020	18454 SW 97 AVF.	EDNA M THOMAS	1151 SANDUSKY STREET SE	PALM BAY, FL 32909	0384 1 F/A/U 30-6005-001-0020 5 56 40 508 OF PB 1-4 PORT OF LOT 1 DESC BEGINE COR OF LOT 1 TH S342.69FT
					W336.77FT N329.31FT E336.90FT TO POBLESS E185.01FT & LESS N40FT FOR
3660050010021	9720 SW 184 ST	VILLAS OF CUTLER BAY LLC	320 MIRACLE MILE STE 201	CORAL GABLES, FL 33134	R/W LOT SIZE 43674 SQ FT OR 20466-0685 0602 4 F/A/U 30-6005-001-0021
	10.100.001.07.110	THE PARTY OF THE CONTRACT OF THE PARTY OF TH	anago Enablio noan	WAN C 27117 7022	AREA OF CURVE IN NE COR FOR R/W LOT SIZE 17266 SQ FT OR 18030-4987 0398 6 FAU 30 6005 001 0022
3660050010022	18400 SW 97 AVE	EDWARD P MACDOUGALL. &W BARBARA J	18400 FRANJO ROAD	MIAMI, FL 33157-7023	5 56 40 .282 AC M/L SUB OF PB 1-4 582FT OF E185FT OF N342FT OF LOT 1 LESS
3660050010023	18460 SW 97 AVE	JOSE A & EVA SANABRIA CO-TRS	12850 SW 4 CT #1405	PEMBROKE PINES, FL 33027	E35FT FOR ST LOT SIZE 82.000 X 150 OR 15939 3352 0493 5 COC 22244-4566 04 2004 4 F/A/U 30 6005-001-0023 COC 24878-0098 05 2006 5
	10100011011110				5 56 40 .26 AC M/L SUB OF PB 1-4 BFG 160FTS & 35FTW OF NE COR OF LOT 1
3660050010024	18450 SW 97 AVE	HUBERT A & MICHAEL G THOMAS	21950 SW 184 AVE	MIAMI, FL 33170	W150FT S75FT E150FT N75FT TO POB LOT SIZE 75.000 X 150 OR 16090-0489 0993 1 F/A/U 30-6005-001-0024
					5 56 40 .47 AC SUB OF PB 1-4 BEG 42FTN OF S/L TR 4 & E/L US 1 PB 50-89 TH NELY187.9FT TH E PARR C/L QUAIL ROOST DR 150FT SWLY187.9FT W150FT TO
3660050010080	18545 S DIXIE HWY	SONY INVESTMENT REAL ESTATE INC	1553 SAN IGNACIO AVE	CORAL GABLES, FL 33146-3006	POBILESS S35FT FOR R/W OR 21579-3357 082003 6 F/A/U 3U-6005-001-0080 5 56 40 SUB OF PB 1-4 PORT OF TR 12 DES BEG AT NE COR OF TR 12 TH 5 89 DEG
					W 32.25FT S 22 DEG W 370FT S 89 DEG W 108.27FT N 22 DEG E 390.19FT S 88
3660050010091		CUTLER BAY TOWN CENTRE LLC	15715 S DIXIE HWY	PALMETTO BAY, FL 33157	DEG E 132.68FT S 00 DEG E 15.02FT TO POB LOT SIZE 39307 SQ FT F/A/U 30- 6005-001-0091 COC 23424-0601 04/2005
3000030010031		COLLA INT TOM VEHILL II.	i i i i i i i i i i i i i i i i i i i	, Adverto BAI, 12 00101	5 56 40 .849 AC SUB OF PB 1-4 PT OF LOTS 4 12 13 BEG X OF W/L US 1 & C/L SW
					186 ST SWLY237.48FT DUE W200FT NELY237.48FT E ALG C/L SW 186 ST 200FT TO POB LESS N3SFT FOR ST PR ADD 18600 US 1 LOT SIZE IRREGULAR OR 18316-
3660050010410	18600 S DIXIE HWY	SUNSHINE DADE INVEST LLC	1650 NW 87 AVE	DORAL, FL 33125	1488-1559 1098 5 (79) F/A/U 30-6005-0 5 56 40 48 AC M/L SUB OF PB 1-4 PT LOTS 12 & 13 BEG 237.48FT SWLY OF X OF
				•	W/L US 1 & C/L SW 186 ST CONT SWLY 100FT W232.47FT NELY 99.99FT
3660050010460	18660 S DIXIE HWY	COSINUS PROPERTIES INCC/O JACK THOMAS INC	338 MINORCA AVE	CORAL GABLES, FL 33134	E232.5FT TO POB LOT SIZE 20924 SQ FT OR 12001-750 1283 5 F/A/U 30-6005- 001-0460
			PO BOX 970614		5 56 40 BEL-AIRE SEC 1 PB 65-36 LOT 8 BLK 5 LOT SIZE 75.400 X 110 OR 16890- 4182 0895 1 F/A/U 30-6005-004-0980
3660050040980		GONZALO RAMOS			BEL-AIRE SEC 1 PB 65-36 LOT 9 BLK 5 LOT SIZE 75 X 110 OR 15708-2466 1192.1
3660050040990	18730 LENAIRE DR	MICHAEL S HANDSCHMANN &W MARIA E	18730 LENAIRE DR		F/A/U 30-6005-004-0990 BEL-AIRE SEC 1 PB 65-36 LOT 10 BLK 5 LOT SIZE 75.000 X 110 OR 1970-1218 0
3660050041000	18720 LENAIRE DR	GABRIFL ARANGO &W ARACELLY	11756 SW 117 PL		2001 1 F/A/U 30-6005-004-1000 BEL AIRE SEC 1 PB 65-36 COT 11 BLK 5 LOT SIZE 75:000 X 110 73R-305718 F/A/U
3660050041010	18710 LENAIRE DR	EVAN D MCLEAN & W MARTA	18710 LENAIRE DR	PERRINE, FL 33157-6960	30-6005-004-1010
3660050041020		CESAREO FERNANDEZ	18700 LENAIRE DR	MIAMI, FL 33157-6960	5 56 40 BEL-AIRE SEC 1 PB 65-36 LOT 12 BLK 5 LOT SIZE 75,000 X 110 OR 14875- 835 0191 5 F/A/U 30-6005-004-1020
					5 \$6 40 BEL-AIRE SEC 1 PB 65-36 LOT 13 BLK 5 LOT SIZE 75,000 X 110 OR 18385
3660050041030	18680 LENAIRE DR	MEDEROS INVESTMENT'S L L C	13873 SW 41 TER		0186 1298 4 F/A/U 30-6005-004-1030 BEL-AIRE SEC 1 PB 65-36 LOT 14 BLK 5 LOT SIZE 75.000 X 110 OR 19254-0969
3660050041040	18670 LENAIRE DR	SARA PRENDES	18670 LENAIRE DR	MIAMI, FL 33157-6961	072000 1 COC 21446-1737 06 2003 1 F/A/U 30-6005-004-1040

Attachment "C" (page 11 of 21)

		T)		5 56 40 BEL-AIRE SEC 1 PB 65-36 LOT 15 BLK 5 LOT SIZE 75.000 X 110 CASE# 03
3660050041050	18660 LENAIRE DR	GERMANO CARREIRA &WPEGGY CARREIRA	18660 LENAIRE DR	MIAMI, FL 33157-6961	0516 CP F/A/U 30-6005-004-1050 COC 23725-2654 07 2005 1
3660050041060	18650 LENAIRE DR	JUAN M FERNANDEZYESENIA FERNANDEZ	18650 LENAIRF DR	CUTLER BAY, FL 33157-6961	BEL-AIRE SEC 1 PB 65-36 LOT 16 BLK 5 LOT SIZE IRREGULAR OR 14717-2961 0990 1 F/A/U 30-6005-004-1060 COC 26282-1907 03 2008 5 BEL-AIRE SEC 1 PB 65-36 LOT 17 BLK 5 LOT SIZE 75,000 X 110 OR 16720-1415
3660050041070	18640 LENAIRE DR	KEVIN ARMSTRONG	18640 LENAIRE DR	м(АМ), FL 33757-6961	0.395 1 F/A/U 30-6005-004-1070 BBL-AIRE SEC 1 PB 65-36 LOT 18 BLK 5 LOT SIZE 75.000 X 110 OR 18456-3556
3660050041080	18630 LENAIRE DR	RAY B TEACHEY &W EVELYN	18630 LENAIRE DR	MIAMI, FL 33157-6961	0199 5 F/A/U 30-6005 004-1080
3660050041090	18620 LENAIRE DR	EDWIN TINOCOJESSICA CABRERA	11041 SW 161 ST	MIAMI, FL 33157	5 96 40 BEL AIRE SEC 1 PB 65 36 LOT 19 BLK 5 LOT SIZE B1.900 X 110 OR 16510 2344 0894 1 F/A/U 30-6005-004-1090
3660050041100	18610 LENAIRE DR	DOLORES BATKOJEAN F BATKO	18610 LENAIRE DR	CUTLER BAY, FL 33157	5 56 40 BEL-AIRE SEC 1 PB 65-36 LOT 20 BLK 5 LOT SIZE 82.360 X 110 OR 16295 5410 0394 1 F/A/U 30-6005-004-1100 BEL-AIRE SEC 1 LOT 21 LOT SIZE 10485 SQ FT OR 11058-899 0281 4 F/A/U 30-
3660050041110	18600 LENAIRE DR	ALFJANDRO MEDINAGLORIA INES MEDINA	18600 LENAIRE DR	CUTLER BAY, FL 33157	6005-004-1110
3660050041120	9970 BELGRADE RD	BETTY A DUNNING	9970 BELGRADE RD	MIAMI, FL 33157-6910	BFL-AIRE SEC 1 PB 65-36 LOT 1 BLK 6 LOT SIZE 99.000 X 125 F/A/U 30-6005-004 1120 BBL-AIRE SEC 1 PB 65-36 LOT 2 BLK 6 LOT SIZE 75.000 X 125 OR 18165-1462
3660050041130	9960 BELGRADE RD	CHRISTIAN G WILSON	130 HICKORY RD	WESTON, MA 02493	0598 1 COC 22776-0739 10 2004 4 F/A/U 30-6005-004-1130 5 S6 40 REL-AIRE SEC 1 PB 65-36 LOT 3 BLK 6 LOT SIZE 75.000 X 125 F/A/U 30-
3660050041140	9950 BELGRADE RD	MURRAY R CHINNERS EST OF	9950 BELGRADE RD	MIAMI, FL. 33157-6910	6005-004-1140 5 56 40 BEL-AIRE SEC 1 PB 65-36 LOT 14 BLK 6 LOT SIZE 78.000 X 125 OR 18808
3660050041250	9844 STERLING DR	ANTONIO TERAN	9844 STERLING DR	MIAMI, FL 33157-6950	3903 0999 1 F/A/U 30-6005-004-1250 \$ 56 40 BEL-AIRE SEC 1 PB 65-36 LOI 15 BLK 6 LOT SIZE 78.000 X 125 OR 19257
3660050041260	9836 STERLING DR	OJ JOHNSON INC	7521 SW 165 TERR	MIAMI, FL 33157-3846	3126 082000 1 F/A/U 30-6005-004-1260 BEL-AIRE SEC 1 PB 65-36 LOT 16 BLK 6 LOT SIZE 78.000 X 125 OR 14301-3115
3660050041270	9830 STERLING DR	LESLIA GARCIA	9830 STERLING DR	MIAMI, FL 33157	1089 1 F/A/U 30 6005-004-12/0 BEL-AIRE SEC 1 PB 65-36 LOT 17 BLK 6 LOT SIZE 78.000 X 125 F/A/U 30-6005-
3660050041280	9820 STERLING DR	JUDITH E CLIFFORD LEREM JAMES PHILLIP CLIFFORD	9820 STERLING DRIVE	MIAMI, FL 33157	004-1280 S 56 40 BEL-AIRE SEC 1 PB 65-36 LOT 18 BLK 6 LOT SIZE 78.000 X 125 OR 17277
3660050041290	9810 STERLING DR	BEVERLY F WALTON LEREM CHRISTINE M CLARKE	9810 STERLING DR	MIAMI, FL 33157-6950	2.766 0796 1 F/A/U 30-6005-004-1290 COC 24737-2197 05 2006 5 5 56 40 BEL-AIRE SEC 1 PB 65-36 LOT 19 BLK 6 LOT SIZE 78.000 X 125 OR 21052
3660050041300	9800 STERLING DR	EMERSON M GAITANJOANNA M GAITAN	9800 STERLING DR	CUTLER BAY, FL 33157	2865 022003 4 F/A/U 30-6005-004-1300 BEL-AIR: SEC 1 PB 65-36 LOT 20 BLK 6 LOT SIZE 78,000 X 125 OR 18736-4473
3660050041310	9780 STERLING DR	ANA CRISTINA RODRIGUEZ ELIZABETH SISSI GARLANDDOUGLAS NATHANIEL	9780 STERLING DR	CUTLER BAY, FL 33157	0799 1 COC 21660 3861 08 2003 4 F/A/H 30-6005 004-1310 5 56 4 0 BEL-AIRE SEC 1 PB 65-36 LOT 21 BLK 6 LOT 512E 78.000 X 125 OR 19165
3660050041320	9770 STERLING DR	GARLAND	9770 STERLING DR	CUTLER BAY, FL 33157	2365 062000 1 F/A/U 30-6005-004-1320 5 56 40 BEL-AIRE SEC 1 PB 65-36 LOT 22 BLK 6 LOT SIZE 78.000 X 125 OR 9407
3660050041330	9760 STERLING DR	DANIELLE CHRISTINE DIVO	9760 STERLING DR	CUTLER BAY, FL 33157	1018 F/A/U 30-6005-004-1330 COC 25492-3998 / 3996 0307 6
3660050041340	9750 STERLING DR	JENNIFER HOLCOMBEDAVID L HOLCOMBE III	9750 STERLING DR	CUTLER BAY, FL 33157	BEL-AIRE SEC 1 PB 65-36 LOT 23 BLK 6 LOT SIZE 78.000 X 125 OR 15802-4149 0193 1 COC 23053-1403 01 2005 1 F/A/U 30-6005-004-1340 5 56 40 BEL-AIRE SEC 1 PB 65-36 LOT 24 BLK 6 LOT SIZE 78.000 X 125 COC
3660050041350	9740 STERLING DR	BI LIAN CHEN LEREM YONG PEI CHEN	9555 TIFFANY DRIVE	MIAMI, FL 33157	3 36 40 BEC ARRESEC 1 PB 65-36 LOT 25 BLK 6 TOT SIZE 78.000 X 125 OR 20602-3114
3660050041360	9730 STERLING DR	JOYCE M GROSS	8413 GROVE ST	SILVER SPRING, MD 20910	082002 6 COC 22800-1676 11 2004 1 F/A/U 30-6005-004-1360 COC 26005- 3521 10 2007 5
3660050041370	9720 STERLING DR	ISMAEL LLERA MENA	9720 STERLING DR	MIAMI, FL 33157	5 56 40 BEL-AIRE SEC 1 PB 65-36 LOT 26 BLK 6 LOT SIZE 78,000 X 125 OR 16933 2185 0995 1 COC 21386-2233 05 2003 4 F/A/U 30-6005-004-1370
3660050041380		EDWIN ORTIZ &W LILIAN	9710 STERLING DR	MIAMI, FL 33157-6948	BEL-AIRE SEC 1 PB 65-36 LOT 27 BLK 6 LOT SIZE 78.000 X 125 OR 17493-1294 1296 1 F/A/U 30-6005-004-1380
3660050041390			JI TO GIGHTANO DA		5 3G 40 BEL-AIRE SECT PB 65-36 LOT 28 BLK 6 LOT SIZE 78,000 X 125 OR 18080
	18691 LENAIRE DR	MARIO J PEREZ &W TERESA M	18691 LENAIRE DR	MIAMI, FL 33157-6955	5 56 40 BEL-AIRE SEC 1 PB 65 36 LOT 1 BLK 7 LOT SIZE 100,000 X 110 OR 17295 2716 0696 1 F/A/U 30-6005-004-1400 COC 24520-2387 05 2006 5
	***************************************				5 56 40 BEL-AIRE SEC 1 PB 65-36 LOT 2 BLK 7 LOT SIZE 80.000 X 110 OR 10124
3660050041410 1 3660050041420 1		JANICE DIKE LEREM WATCHTOWE BIBLE & TRACT JANICE G DIKE LEREM WATCHTOWER BIBLE AND TRACT	9941 BELVILLE RD	PERRINE, FL 33157-6924	1840 0578 4 F/A/U 30-6005-004-1410 5 56 40 BEL-AIRE SEC 1 PB 65-36 LOT 3 BLK 7 LOT SIZE 80.000 X 110 OR 15879- 1973 0393 1 F/A/U 30-6005-004-1420
1070 2070 00000 0000			9941 BELVILLE RD	PERRINE, FL 33157	5-56 40 BEL AIRE SECT 1 PB 65-36 LOT 4 BLK 7 LOT SIZE 80.00 X 110 OR 17625- 0675 0497 1 F/A/U 30-6005-004-1430
3660050041430		GALE S NELSON &W SHAUNTELL D	4255 SW 153 TERR	MIRAMAR, FL 33027	BEL-AIRE SEC 1 PB 65-36 LOT 5 BLK 7 LOT SIZE 80,000 X 110 OR 15874-3828
3660050041440 1		GERMAN SANCHEZMARILYN SANCHEZ	10163 SW 199 ST	CUTLER BAY, FL 33157	0493 1 F/A/U 30-6005-004-1440 BEL-AIRE SEC 1 PR 65-36 LOT 6 BLK 7 LOT SIZE 80.000 X 110 F/A/U 30-6005-004
3660050041450 1	***************************************	JOAN LOIS REESE	18641 LENAIRE DR	PERRINE, FL 33157-6955	1450 BEL-AIRE SEC 1 PR 65-36 LOT 7 BLK 7 LOT SIZE 84.000 X 110 OR 12514-1222
3660050041460 1		EUSEBIO & DANIEL GONZALEZ	18610 BELVIEW DR	MIAMI, FL 33157-6920	0185 1 F/A/U 30-6005-004-1460 BEL-AIRE SEC 1 PB 65-36 LOT 8 BLK 7 LOT SIZE 86.000 X 110 OR 10832-1034
3660050041470 1		DEBORAH S RICHARDS	18621 LENAIRE DR	MIAMI, FL 33157-6955	0880 5 F/A/U 30-6005-004-1470 BEL-AIRE SEC 1 PB 65-36 LOT 9 BLK 7 LOT SIZE 86.000 X 110 OR 13127-1872
3660050041480 1	18611 LENAIRE DR	WILLIAM L MOSS	18611 LENAIRE DR	CUTLER BAY, FL 33157	1186 1 F/A/U 30-6005-004-1480 BEL-AIRE SEC 1 PB 65-36 LOT 10 BLK 7 LOT SIZE 99.330 X 110 F/A/U 30-6005
3660050041490	18601 LENAIRE DR	O M D NEW BEGINNINGS INC	11225 SW 95 ST	MIAMI, FL 33176	004-1490

Attachment "C" (page 12 of 21) 5 56 40 BEL-AIRE SEC 1 PB 65-36 LOT 11 BLK 7 LOT SIZE 102.110 X 110 OR 20603-2837 082002 1 F/A/U 30-6005-004-1500 18600 BELVIEW DR MIAMI, FL 33157-6920 3660050041500 18600 BELVIEW DR CINDY L DRISKA BEL-AIRE SEC 1 PB 65-36 LOT 12 BLK 7 LOT SIZE 90.000 X 110 74R-139704 F/A/U 30-6005-004-1510 3660050041510 18610 BELVIEW DR JOSEFINA GONZALEZ 18610 BELVIEW DR MIAMI, FL 33157-6920 BEL-AIRE SEC 1 PB 65-36 LOT 13 BLK 7 LOT SIZE 90.000 X 110 OR 17176-0635 18620 BELVIEW DRIVE CUTLER BAY, FL 33157 0396 1 F/A/U 30-6005-004-1520 3660050041520 18620 BELVIEW DR MARTIN ERRAZOLAVILMA RODRIGUEZ BEL-AIRE SEC 1 PB 65-36 LOT 14 BLK 7 LOT SIZE 90,000 X 110 OR 11945-1276 1083 1 F/A/U 30-6005-004-1530 3660050041530 18630 BELVIEW DR ROBERT METZLER &W PEGI 18630 BELVIEW DR MIAMI, FL 33157-6920 5 56 40 BEL AIRE SEC 1 PB 65-36 LOT 15 BLK 7 LOT SIZE 77.140 X 110 OR 19914 0270 092001 4 COC 22121-2134 03 2004 1 F/A/U 30-6005-004-1540 18640 BELVIEW DR HECTOR LUIS COLON VELEZ JRDIANA MARIE ARVELO 18640 BELVIEW DR CUTLER BAY, FL 33157 3660050041540 BEL-AIRE SEC 1 PB 65-36 LOT 16 BLK 7 LOT SIZE 75,000 X 110 OR 13086-1505 1186 1 F/A/U 30-6005-004-1550 18650 BELVIEW DR MIAMI, FL 33157-6920 18650 BELVIEW DR JOSE FRAIZ 3660050041550 BFL-AIRE SEC 1 PB 65-36 LOT 17 BLK 7 LOT SIZE 75,000 X 110 OR 17902-0925 18660 BELVIEW DR MIAMI, FL 33157 0297 4 F/A/U 30-6005-004-1560 18660 BELVIEW DR VICTOR R PENA 3660050041560 5 56 40 BEL-AIRE SEC 1 PB 65-36 LOT 18 BLK 7 LOT SIZE 75,000 X 110 COC 22412-1690 06 2004 5 F/A/U 30-6005-004-1570 COC 25502-0304 04 2007 5 18670 BELVIEW DR MIAMI, FL 33157 3660050041570 18670 BELVIEW DR FLVIRA J MOSCOSO 5 56 40 BEL-AIRE SEC 1 PB 65-36 LOT 19 BLK 7 LOT SIZE 75:000 X 110 OR 18859-1916 1099 1 COC 22244-3032 04 2004 4 F/A/U 30-6005-004-1580 GLENDA TREJOALFREDO TREJO 18680 BELVIEW DR MIAMI, FL 33157-6920 18680 BELVIEW DR 3660050041580 BEL-AIRE SEC 1 PB 65-36 LOT 20 BLK / LOT SIZE 75.000 X 110 OR 19641-0940 042001 1 F/A/U 30-6005-004-1590 18690 BELVIEW DR 18690 BELVIEW DR MIAMI, FL 33157-6920 3660050041590 5 56 40 BEL-AIRE SEC 1 PB 65-36 LOT 21 BLK 7 LOT SIZE 100.000 X 110 OR STEPHEN T HUNT & JORGE L. MUNOZ & AMAPARO 18700 BELVIEW DR MIAMI, FL 33157-6952 17883-0066 1197 1 F/A/U 30-6005-004-1600 JIMENEZ 366005004160D 18700 BELVIEW DR BEL, AIRE SEC 1 LOT 1 BLK 8 PB 65-36 LOT SIZE 100.000 X 110 F/A/U 30-6005-004-1610 COC 24901-1838 08 2006 1 3660050041610 | 18711 BELVIEW DR CARLOS M DE J. PRADO IIIJAMIE E PRADO 18711 BELVIEW DR MIAMI, FL. 33157 5 56 40 BFL AIRE SEC 1 PB 65-36 LOT 2 BLK 8 LOT SIZE 75,000 X 110 OR 19553-1542 032001 1 F/A/U 30-6005-004-1620 MIAMI, FL 33157-6958 3660050041620 18701 BFLVIEW DR STUART LONES & DIANE SABO 18701 BELVIEW DR BEL-AIRE SEC 1 PB 65-36 LOT 3 BLK 8 LOT SIZE 75.000 X 110 OR 20306-3968 032002 4 F/A/U 30-6005-004-1630 18691 BELVIEW DR DONALD J BELLINGERTERA N FANNIN ETALS 18691 BELIVIEW DRIVE CUTLER BAY, FL 33157 3660050041630 BEL-AIRE SEC 1 PB 65-36 LOT 4 BLK 8 LOT SIZE 75,000 X 110 OR 19670-1931 042001 6 COC 22836-1946 09 2004 4 F/A/U 30-6005-004-1640 JUAN C GARCIA JRJULIE GORDILS 18681 BELVIEW DR CUTLER BAY, FL 33157 3660050041640 18681 BELVIEW DR BEL-AIRE SEC 1 PB 65-36 LOT 5 BLK 8 LOT SIZE 75,000 X 110 OR 16048-0516 0993 1 F/A/U 30-6005-004-1650 3660050041650 5 56 40 BEL-AIRE SEC 1 PB 65-36 LOT 6 BLK 8 LOT SIZE 75.000 X 110 OR 15139-2175 0791 1 F/A/U 30-6005-004-1660 18661 BELVIEW DR MIAMI, FL 33157-6919 3660050041660 18661 BELVIEW DR WILLIAM J FEUER &W ANNE E 5 56 40 BEL-AIRE SEC 1 PR 65-36 LOT 7 BLK 8 LOT SIZE 77.000 X 110 OR 19492-4941 012001 6 COC 23410 0003 05 2005 1 F/A/U 30-6005-004-1670 18651 BELVIEW DR CUTLER BAY, FL 33157 ORLANDO V RODRIGUEZ JRPATRICIA PRINS 3660050041670 18651 BELVIEW DR BEL-AIRE SEC 1 PB 65-36 LOT 8 BLK 8 LOT SIZE 79.000 X 110 OR 21039-3236 112002 5 COC 21533-0807 05 2003 6 F/A/U 30 6005-004-1680 CUTLER BAY, FL 33157 3660050041680 18641 BELVIEW DR JORGE SEPULVEDACINDY MARIE SEPULVEDA 18641 BELVIEW DR 5 56 40 BEL-AIRE SEC 1 PB 65-36 LOT 9 BLK 8 LOT SIZE 79.000 X 110 OR 20472-16922 SW 112 CT #V-3343 MIAMI, FL 33157 0207 062002 1 F/A/U 30-6005-004-1690 3660050041690 18631 BELVIEW DR JAIME CASTILLOMYRIAM CASTILLO BEL-AIRE SEC 1 PB 65-36 LOT 10 BLK 8 LOT SIZE 79,000 X 110 F/A/U 30-6005-004-1700 CUTLER BAY, FL. 33157 3660050041700 18621 BELVIEW DR NELSON GARCIA 18621 BELVIEW DR BEL. AIRE SEC 1 PB 65-36 LOT 11 BLK 8 LOT SIZE 79,000 X 110 OR 18331-3942 MIAMI, FL 33189 1098 6 F/A/U 30-6005-004-1710 18611 BELWIEW DR 3660050041710 18611 BELVIEW DR FELINA PEREZ BELL AIRE SEC 1 PB 65-36 LOT 12 BLK 8 LOT SIZE 94,480 X 110 OR 18930-1977 1299 4 F/A/U 30-6005-004-1720 CUTLER BAY, FL 33157 3660050041720 18601 BELVIEW DR MARIO GUERRA 18601 BELVIEW DR BEL-AIRE SEC 1 PB 65-36 LOT 13 BLK 8 LOT SIZE 101.050 X 110 OR 19308-4599 082000 1 COC 22007-2277 11 2003 1 F/A/U 30-6005-004-1730 3660050041730 18600 BELMONT DR MICHELLE CORTINAJUAN C CHANQUIN 18600 BELMONT DR MIAMI, FL 33157-6912 BEL-AIRE SEC 1 P8 65-36 LOT 14 BLK 8 LOT SIZE 79,000 X 110 PROB CS# 89-1710(01) 1289 5 F/A/U 30-6005-004-1740 3660050041740 S 56 40 BEL-AIRE SEC 1 PB 65-36 LOT 15 BLK 8 LOT SIZE 79,000 X 110 OR 17582-3328 0397 1 F/A/U 30-6005-004-1750 COC 24109-4076 12 2005 1 3660050041750 5 56 40 BEL. AIRE SEC 1 PB 65-36 LOT 16 BLK 8 LOT SIZE 79,000 X 110 F/A/U 30-18630 BELMONT DR MIAMI, FL 33157 6005-004-1760 3660050041760 | 18630 BELMONT DR DAPHNE I MANN LEREM KIMBERLY POGODZINSKI BEL-AIRE SEC 1 PB 65-36 LOT 17 BLK 8 LOT SIZE 79,000 X 110 OR 20600-4947 082002 1 F/A/U 30-6005-004-1770 3660050041770 | 18640 BELMONT DR NURY A CHILMAZA 18640 BELMONT DR MIAMI, FL 33157 BEL-AIRE SEC 1 PB 65-36 LOT 18 BLK 8 LOT SIZE 78.360 X 110 OR 20371-3376 CUTLER BAY, FL 33157-6912 082001 4 COC 23483-4320 05 2005 1 F/A/U 30-6005-004-1780 3660050041780 | 18650 BELMONT DR .AZARO TOSCANOJESSICA VIQUEZ 18650 BELMONT DR 5 56 40 BEL-AIRE SEC 1 PB 65-36 LOT 19 BLK 8 LOT SIZE 83,000 X 110 F/A/U 30 18660 BFLMONT DR CUTLER BAY, FL 33157 6005-004-1790 3660050041790 18660 BELMONT DR FRANCES T SANSONE TRSFRANCES T SANSONE BEL-AIRE SEC 1 PB 65-36 LOT 20 BLK 8 LOT SIZE 83.000 X 110 F/A/U 30-6005-004-1800 CUTLER BAY, FL 33157 3660050041800 18670 BELMONT DR FRANK MARTINEZ 18670 BELMONT DR BEL. AIRE SEC 1 PB 65-36 LOT 21 BLK 8 LOT SIZE 83,000 X 110 OR 16393-2157 0694 5 F/A/U 30-6005-004-1810 3660050041810 | 18680 BELMONT DR DANIEL A RIVERO 18680 BELMONT DR CUTLER BAY, FL 33157 BEL-AIRE SEC 1 PB 65-36 LOT 22 BLK 8 LOT SIZE 83.000 X 110 OR 10475-1324 0679 6 F/A/U 30-6005-004-1820 CHARLES E BENN II 9720 SW 119 ST MIAMI, FL 33176-4136 3660050041820 | 18690 BELMONT DR 5 56 40 BEL-AIRE SEC 1 PB 65-36 LOT 23 BLK 8 LOT SIZE 83.000 X 110 OR 17076-2582 0196 4 COC 21299-4041 23713-2684 0503 1 F/A/U 30-6005-004-1830 18700 BELMONT DR CUTLER BAY, FL 33157 3660050041830 18700 BELMONT DR RENE RODRIGUEZ BEL-AIRE SEC 1 PB 65-36 LOT 24 BLK 8 LOT SIZE 100,000 X 110 OR 10106 1873 18710 BELMONT DR MIAMI, FL 33157-6914 0778 1 F/A/U 30-6005-004-1840 3660050041840 18710 BELMONT DR C P MIGLIACCIO &W MARTHA JEAN

Attachment "C" (page 13 of 21) BEL-AIRE SEC 1 PB 65-36 LOT 1 BLK 9 LOT SIZE 100,000 X 110 OR 12648-1927 18721 BELMONT DR CUTLER BAY, FL 33157 0985 1 F/A/U 30-6005-004-1850 3660050041850 18721 BELMONT DR MICHELLE JACQUELINE DE LA CRUZ BEL-AIRE SEC 1 PB 65-36 LOT 2 BLK 9 LOT SIZE 81,000 X 114 OR 13848-0482 0988 1 COC 22080-3375 02 2004 1 F/A/U 30-6005-004-1860 18711 BELMONT DR NANCY P SAFREED 18711 BELMONT DR MIAMI, FL 33157-6913 3660050041860 5 56 40 BEL-AIRE SEC 1 PB 65-36 LOT 3 BLK 9 LOT SIZE 81.000 X 121 OR 14914-2000 0291 1 F/A/U 30-6005-004-1870 18701 BELMONT DR CUTLER BAY, FL 33157 18701 BELMONT DR TABITHA A ARAGON 3660050041870 BEL-AIRE SEC 1 PB 65-36 LOT 4 BLK 9 LOT SIZE 81,000 X 128 OR 19140-1350 062000 6 COC 22812-0941 10 2004 1 F/A/U 30-6005-004-1880 MIAMI, FL 33157-6911 3660050041880 | 18691 BELMONT DR MARCO PRATA &W ZORAIDA 18691 BELMONT DR 5 56 40 BEL-AIRE SEC 1 PB 65-36 LOT 5 BLK 9 LOT SIZE 81.000 X 135 OR 18877-2108 1199 1 F/A/U 30-6005-004-1890 18681 BELMONT DR MIAMI, FL 33157-6911 3660050041890 18681 BELMONT DR RENE O RAMOS 5 56 40 BEL, AIRE SEC 1 PB 65-36 LOT 6 BLK 9 LOT SIZE 81,000 X 141 OR 19974-2921 10 2001 4 F/A/U 30-6005-004-1900 18660 BELMONT DR MIAMI, FL 33157-6912 FRANCIS T SANSONE &MARIA S SMOAK 3660050041900 | 18671 BELMONT DR BEL-AIRE SEC 1 PB 65-36 LOT / BLK 9 LOT SIZE 77.060 X 150 OR 17379-1176 ERNESTO DIAZ DE LAS CUEVASLEGNA PEREZ ROJAS CUTLER BAY, FL 33157 0996 1 F/A/U 30-6005-004-1910 18661 BELMONT DR 3660050041910 | 18661 BELMONT DR BEL-AIRE SEC 1 PB 65-36 LOT 8 BLK 9 LOT SIZE 75.000 X 147 OR 11832-1138 0683 1 F/A/U 30-6005-004-1920 18651 BELMONT DR MIAMI, FL 33157-6911 3660050041920 | 18651 BELMONT DR STEVEN COPESTICK BEL-AIRE SEC 1 PB 65-36 LOT 9 BLK 9 LOT SIZE 80.000 X 132 OR 17721-2746 0797 1 F/A/U 30-6005-004-1930 MIAMI, FL 33177 18641 BELMONT DR 3660050041930 18641 BELMONT DR MARTHA D SUAREZ BEL AIRE SEC 1 PB 65-36 LOT 10 BLK 9 LOT SIZE 79,000 X 119 OR 19471-3861 122000 1 F/A/U 30-6005-004-1940 CUTLER BAY, FL 33157 ANGELA TATIANA PINZON 18631 BELMONT DR 3660050041940 18631 BELMONT DR 5 56 40 BEL AIRE SEC 1 PB 65-36 LOT 11 BLK 9 LOT SIZE 78.000 X 110 F/A/U 30-MIAMI, FL 33157 6005-004-1950 18621 BELMONT DR 3660050041950 | 18621 BELMONT DR THE REGNA FAMILY TRSCARMINE L REGNA BEL-AIRE SEC 1 PB 65-36 LOT 12 BLK 9 LOT SIZE 78.000 X 106 F/A/U 30-6005 004-1960 18611 BELMONT DR MIAMI, FL. 33157-6911 3660050041960 18611 BELMONT DR INGRID S PRAZINKO 15 56 40 BEL-AIRE SEC 1 PB 65-36 LOT 13 BLK 9 LOT SIZE 100.470 X 105 OR 13397-2616 0887 1 F/A/U 30-6005-004-1970 MIAMI, FL 33157-6911 3660050041970 18601 BELMONT DR JOSEPH W BIANDOLA &W CHERIE L 18601 BELMONT DR 5 56 40 BEL AIRE SEC 1 PB 65-36 LOT 14 BLK 9 LOT SIZE 100.000 X 113 OR 15755-3508 1292 1 F/A/U 30-6005-004-1980 CUTLER BAY, FL 33157 AGUSTIN A LAFONT CASTELLONCELIA J HERNANDEZ 18600 SW 98 AVE 3660050041980 18600 SW 98 AVE 5 56 40 BEL-AIRE SEC 1 PB 65-36 LOT 15 BLK 9 LOT SIZE 80.000 X 120 OR 18057 2539 0398 4 F/A/U 30-6005-004-1990 18610 SW 98 AVE CUTLER BAY, FL 33157 3660050041990 18610 SW 98 AVE BRIDGETTE M DESOUZA BEL-AIRE SEC 1 PB 65-36 LOT 16 BLK 9 LOT SIZE 80,000 X 125 OR 18508-2187 0299 4 F/A/U 30-6005-004-2000 COC 25176-3868 12 2006 1 RICARDO CAMPOS MUNOZMARLENE MENENDEZ PINEDA 18620 SW 98 AVE CUTLER BAY, FL 33157-6947 3660050042000 18620 SW 98 AVE 5 56 40 BEL-AIRE SEC 1 PR 65-36 LOT 17 BLK 9 LOT SIZE 75,000 X 130 OR 17716 HOLLYWOOD, FL 33026 2652 0797 1 F/A/U 30-6005-004-2010 11940 NW 23 ST 3660050042010 | 18630 SW 98 AVE ELIO ROMAN &W BARBARA BEL-AIRE SEC 1 PB 65-36 LOT 18 BLK 9 LOT SIZE 75.000 X 136 OR 18629-2556 0599 1 F/A/U 30-6005-004-2020 MIAMI, FL 33196 15242 SW 146 ST 3660050042020 18640 SW 98 AVE SHATDAL KAMAL &W DEEPTI BEL-AIRE SEC 1 PB 65-36 LOT 19 BLK 9 LOT SIZE 75.130 X 146 OR 19039-4058 032000 4 F/A/U 30-6005-004-2030 9955 SW 102 AVENUE RD MIAMI, FL 33176 ANNALIET TORRES 3660050042030 18650 SW 98 AVE BEL-AIRE SEC 1 PB 65-36 LOT 20 BLK 9 LOT SIZE 15134 SQ FT OR 17626-1721 MIAMI, FL 33157-6949 0497 4 F/A/U 30-6005-004-2040 3660050042040 9801 STERLING DR STEVEN G ENGELMEYER &W JOAN C 9801 STERLING DR BEL-AIRE SEC 1 PB 65-36 LOT 21 BLK 9 LOT SIZE 83.000 X 166 OR 17081-2711 0195 1 F/A/U 30-6005-004-2050 9815 STERLING DR MIAMI, FL 33157-6949 3660050042050 9815 STERLING DR THOMAS P FITZGERALD BFL-AIRE SEC 1 PB 65-36 LOT 22 BLK 9 LOT SIZE 81,000 X 143 OR 20347-0551 042002 1 F/A/U 30-6005-004-2060 MIAMI, FL 33157-6949 3660050042060 \9825 STERLING DR CARLOS M SILVEIRA 9825 STERLING DR BEL-AIRE SEC 1 PB 65-36 LOT 23 BLK 9 LOT SIZE 81.000 X 126 OR 18546-0150 0399 1 F/A/U 30-6005-004-2070 MIAMI, FL 33157 3660050042070 9835 STERLING DR Jason C Kirk JTRSJESSICA Mesa JTRS 9835 STERLING DRIVE BEL-AIRE SEC 1 PB 65-36 LOT 24 BLK 9 LOT SIZE 81,000 X 115 OR 16500-3060 0894 1 F/A/U 30-6005-004-2080 JORGE GONZALEZMARIA M ARTILES ABELEDO 9845 STERLING DR CUTLER BAY, FL 33157 3660050042080 | 9845 STERLING DR BEL-AIRE SEC 1 PB 65-36 LOT 25 BLK 9 LOT SIZE 80.000 X 109 F/A/U 30-6005-004-2090 COC 26023-2870 10 2007 1 9855 STERLING DR MIAMI, FL 33177 3660050042090 9855 STERLING DR YILIAN ESTRADA 5 56 40 BEL-AIRE SEC 1 PB 65-36 LOT 26 BLK 9 LOT SIZE 75,000 X 109 OR 17368-2751 0896 4 COC 22735-4058 09 2004 1 F/A/U 30-6005-004-2100 9865 STERLING DR CUTLER BAY, FL 33175 3660050042100 | 9865 STERLING DR CRAIG STEBBINS BEL-AIRE SEC 1 PB 65-36 LOT 1 BLK 10 LOT SIZE 13759 SQ FT OR 19294-4588 082000 4 COC 23029-3321 01 2005 1 F/A/U 30-6005-004-2120 MIAMI, FL 33157-6946 18651 SW 98 AVE 3660050042120 18651 SW 98 AVE ESTEBAN GIL &W DARIS DIAZ BEL-AIRE SEC 1 PB 65-36 LOT 2 BLK 10 LOT SIZE 75,000 X 110 OR 9970-0934 0378-1 F/A/U 30-6005-004-2130 COC 23949-3093 10 2005 1 18641 SW 98 AVE CUTLER BAY, FL 33157 MATHEW ALLEN STAES 3660050042130 18641 SW 98 AVE BEL-AIRE SEC 1 PB 65-36 LOT 3 BLK 10 LOT SIZE 75,000 X 110 OR 18739-4682 0899 4 COC 21546-3636 07 2003 4 F/A/U 30 6005-004-2140 MIAMI, FL 33157-6946 CHRISTINE M CINTRON 18631 SW 98 AVE 3660050042140 18631 SW 98 AVE 5 56 40 BFL AIRE SEC 1 PB 65-36 LOT 4 BLK 10 LOT SIZE 75.000 X 110 OR 17719 CUTLER BAY, FL 33157 2173 0797 4 F/A/U 30-6005-004-2150 18621 SW 98 AVE 3660050042150 18621 SW 98 AVE MEDEROS INVESTMENTS LLC 5 56 40 BEL-AIRE SEC 1 PB 65-36 LOT 5 BLK 10 LOT SIZE 75.000 X 110 OR 15890-2340 0493 1 COC 23087-2994 01 2005 1 F/A/U 30-6005 004-2160 COC 25743-2005 03 2007 1 18615 SW 98 AVE YOISIS PEVIDA &DIANFLYS MARTINEZ JTRS 18615 SW 98 AVE MIAMI, FL 33157 3660050042160 BEL-AIRE SEC 1 PB 65-36 LOT 6 BLK 10 LOT SIZE 100.000 X 110 OR 19768 4554 1062001 4 COC 21343-1922 04 2003 4 F/A/U 30-6005-004-2170 MIREYA CABALLERO JTRSJOSE H CABALLERO JTRS 18601 SW 98 AVE MIAMI, FL 33157 3660050042170 18601 SW 98 AVE BEL-AIRE SEC 1 PB 65-36 LOT 7 BLK 10 LOT SIZE 100.000 X 110 OR 17044-0356 0895 4 COC 22529-3855 07 2004 4 F/A/U 30 6005-004-2180 COC 23848-0785 11301 S DIXIE HWY 5637 MIAMI, FL 33156 10 2005 4 MIAMI305REALESTATE LLC 3660050042180 18600 SW 97 PL BEL-AIRE SEC 1 PB 65-36 LOT 8 BLK 10 LOT SIZE 75.000 X 110 73R-192472 COC 22088-3139 02 2004 1 F/A/U 30-6005-004-2190 MIAMI, FL 33157-6945 18610 SW 97 PL 3660050042190 118610 SW 97 PL AVELINA CABANAS 5 56 40 BEL-AIRE SEC 1 PB 65-36 LOT 9 BLK 10 LOT SIZE 75.000 X 110 OR 17140-MIAMI, FL 33157-6945 4333 0396 1 F/A/U 30-6005-004-2200 18620 SW 97 PL 3660050042200 18620 SW 97 PL KATHY HOUSTON

					Attachment "C" (page 14 of 21)
	10020 CW 02 D	DAYLIN DIAZ	18630 SW 97 PL	CUTLER BAY, FL 33157	BEL-AIRE SEC 1 PB 65-36 LOT 10 BLK 10 LOT SIZE 75.000 X 110 OR 19904-0909 092001 1 F/A/U 30-6005-004-2210
3660050042210		RENE M THOMAS & JORGE L VALLE	18640 SW 97 PL	MIAMI, FL 33157-6945	5 56 40 BEL-AIRE SEC 1 PB 65-36 LOT 11 BLK 10 LOT SIZE 14748 SQ FT OR 16599 5188 1294 1 F/A/U 30-6005-004-2220
<u> </u>	18640 SW 97 PL		18631 SW 97 PL	MIAMI, FL 33157-6944	BEL-AIRE SEC 1 PB 65-36 LOT 1 BLK 11 LOT SIZE 12404 SQ FT OR 16947-1607.
3660050042230	18631 SW 97 Pl.	MARIÉ EVELYN EL BORNO FLORES		CUTLER BAY, FL 33157	BEL-AIRE SEC 1 PB 65-36 LOT 2 BLK 11 LOT SIZE 85.000 X 105 F/A/U 30-6005- 004-2240
3660050042240	18621 SW 97 PL		18621 SW 97 PL		BFI -AIRE SEC 1 PB 65-36 LOT 3 BLK 11 LOT SIZE 85.000 X 105 OR 12243-439 0884 1 F/A/U 30-6005-004-2750 COC 25574-1094 04 2007 1
3660050042250	18611 SW 97 PL	FREDY GAINZA LOPEZNANCY C ALEMAN	18611 SW 97 PL	CUTLER BAY, FL. 33157	5 56 40 BEL-AIRE SEC 1 PB 65-36 LOT 4 BLK 11 LOT SIZE 105.000 X 100 OR 15096-2933 0791 1 F/A/U 30-6005-004-2260
3660050042260	18601 SW 97 PL	EDDY MIGUEL A TACTUK	18601 SW 97 PL	MIAMI, FL 33157	BEL-AIRE SEC 1 PB 65-36 LOT 5 BLK 11 LOT SIZE 105.000 X 100 OR 17057-1810
3660050042270	18600 SW 97 CT	MARIO CALCINA	18600 SW 97 CT	MIAMI, FL 33157-6943	0196 1 F/A/U 30-6005-004-22/0 5 56 40 BEL-AIRE SEC 1 PB 65-36 LOT 6 BLK 11 OR 20134 1598 012002 1 F/A/U
3660050042280	18610 SW 97 CT	OSVALDO AGUILA	18610 SW 97 CT	CUTLER BAY, FL. 33157	30-6005-004-2280 BEL AIRE SEC 1 PB 65-36 LOT 7 BLK 11 LOT SIZE 75.000 X 105 OR 10508-905
3660050042290	18620 SW 97 CT	BARBARA G WILLIAMS	18620 SW 97 CT	MIAMI, FL 33157-6943	0879 6 F/A/U 30-6005-004-2290 BEL-AIRE SEC 1 PB 65-36 LOT 8 BLK 11 LOT SIZE 10714 SQ FT OR 13818-2011
3660050042300	18630 SW 97 CT	ROBERT GIORDANO &W MARIE D	18630 SW 97 CT	MIAMI, FL 33157-6943	0988 1 F/A/U 30-6005-004-2300 BEL-AIRE SEC 1 PB 65-36 LOT 1 BLK 12 LOT SIZE 91.370 X 105 OR 10180-0709
3660050042310	18631 SW 97 CT	JOSEPH L FULLMORE	18631 SW 97 CT	MIAMI, FL. 33157-6942	1078 1 F/A/U 30-6005-004-2310 BEL-AIRE SEC 1 PB 65-36 LOT 2 BLK 12 LOT SIZE 75.000 X 105 OR 20580-1298
3660050042320	18621 SW 97 CT	MARIA D NUNEZ	18621 SW 97 CT	MIAMI, FL 33157	052002 6 COC 22751-0612 09 2004 5 1/A/U 30-6005-004-2320 BEL-AIRE SEC 1 PB 65-36 LOT 3 BLK 12 LOT SIZE 75.000 X 105 COC 22570-1391
3660050042330		JORGE A CARBALLES	18611 SW 97 CT	MIAMI, FL 33157-6942	07 2004 1 F/A/U 30-6005 004 2330 5 56 40 BEL-AIRE SEC 1 PB 65-36 LOT 4 BLK 12 LOT SIZE 90.000 X 105 COC
3660050042340		CORRAINE M HOL TERMANN TRSJOHN M HOLTERMANN LIV TRUST	18601 SW 97 CT	MIAMI, FL 33157	26159-0425 05 2007 5
	18600 SW 97 AVE		18600 SW 97 AVE	MIAMI, FL 33157-7027	5 56 40 BEL AIRE SEC 1 PB 65-36 LOT 5 BLK 12 LOT SIZE 85.000 X 112 OR 11496- 620 0782 5 F/A/U 30-6005-004-2350 COC 24948-0435 09 2006 5
			18610 SW 97 AVE	MIAMI, FL 33157-7027	5 56 40 BEL-AIRE SEC 1 PB 65-36 LOT 6 BLK 12 LOT SIZE 75.000 X 113 OR 18020- 3818 0398 4 COC 21358-2603 06 2003 1 F/A/U 30-6005-004-2360
	18610 SW 97 AVE	JOSE A ALFAROANA MILLANES	18620 SW 97 AVE	MIAMI, FL 33157-7027	BEL-AIRE SEC 1 PB 65-36 LOT 7 BLK 12 LOT SIZE 75.000 X 114 OR 18696-1279
3660050042370	18620 SW 97 AVE	ARNALDO LORENZO			BEL-AIRE SEC 1 PB 65-36 LOT 8 BLK 12 LOT SIZE 88.680 X 114 OR 9531 116 F/A/U 30-6005-004-2380
3660050042380	18630 SW 97 AVE	FRANK VALLES JR	18630 SW 97 AVE	MIAMI, FL 33157	BEL AIRE SEC 3 PB 65: 133 LOT 1 BLX 25 LOT SIZE 116.790 X 125 OR 17593-3973 0337 1 F/A/U 30-6005-008-0960
3660050080960	9701 BEL. AIRE DR	CHARLES WARDLOW &W LILIANA A	9701 BFLAIRE DR	MIAMI, FL 33157-7852	BEL-AIRE SEC 3 PB 65-133 LOT 2 BLK 25 LOT SIZE 81.940 X 125 OR 16267-0612
3660050080970	9711 BEL AIRE DR	ALFIDA RAMOS	9801 BFL AIRE DR	CUTLER BAY, FL. 33157	0294 1 F/A/U 30-6005-008-0970 BEL-AIRE SEC 3 PB 65-133 LOT 3 BLK 25 LOT SIZE 81.940 X 125 OR 15807-4805
3660050080980					0293 1 F/A/U 30 6005 008-0980 BEL-AIRE SEC 3 PB 65-133 LOT 4 BLK 25 LOT SIZE 81.940 X 125 OR 20/19-2529
3660050080990	9731 BEL AIRE DR	WANDA K SIMMONS	9731 BEL AIRE DR	MIAMI, FL 33157-7852	092002 1 F/A/U 30-6005-008-0990 BEL-AIRE SEC 3 PB 65-133 LOT 5 BLK 25 LOT SIZE 81.940 X 125 OR 20962-4691
3660050081000	9741 BEL AIRE DR	DANIEL E ESCOBARJOAN VALASEK BETTY JEAN CORTNER &BETTY JEAN HOUCHIN	9741 BEL AIRE DR	CUTLER BAY, FL 33157	012003 1 F/A/U 30-6005-008-1000 BEL-AIRE SEC 3 PB 65-133 LOT 6 BLK 25 LOT SIZE 81.940 X 125 OR 16806-1679
3660050081010	9751 BEL AIRE DR	CORTNER &BETTT JEAN HOOCHIN	27 TANGLEWOOD RD	NEWNAN, GA 30263	0994 5 F/A/U 30-6005-008-1010 BEL-AIRE SEC 3 PB 65-133 LOT 7 BLK 25 LOT SIZE 81.940 X 125 OR 19065-1565
3660050081020	9761 BEL AIRE DR	CHRISTOPHER P LOPEZ	9761 BEL AIRE DRIVE	CUTLER BAY, FL 33157	042000 1 F/A/U 30-6005-008-1020 BEL-AIRE SEC 3 PB 65-133 LOT 8 BLK 25 LOT SIZE 81.940 X 125 OR 14194-3585
3660050081030	9771 BEL AIRE DR	CHARLES LAUSTED	9771 BELAIRF DR	MIAMI, FL 33157-7852	0789 1 F/A/U 30-6005-008-1030 POINT ROYALE SEC 5 PB 100 2 LOT 1 BLX 9 LOT SIZE 72.550 X 132 OR 20294-
	18605 SW 100 AVE	YAN GONZALEZ	4602 E 101H CT	HIALEAH, FL 33013-2108	3884 032002 1 COC 23458-2274 06 2005 1 F/A/U 30-6005-020-0010
		ROY A FORBES	71 MASSACHUSETTS AVE	BAY SHORE, NY 11706	POINT ROYALE SEC 5 PH 100-2 LOT 2 BLK 9 LOT SIZE 95.450 X 120 OR 12808- 2112 0186 1 F/A/U 30-6005-020-0020
	18615 SW 100 AVE	TOWN & COUNTRY INVESTMENTS	8224 NW 30 TER	MIAMI, FL 33122	POINT ROYALF SEC 5 PB 100-2 LOT 3 BLK 9 LOT SIZE 80.000 X 120 OR 17820- 0081 0997 1 F/A/U 30-6005-020-0030 COC 25502-2566 03 2007 1
	18625 SW 100 AVE			MIAMI, FL 33186	POINT ROYALF SEC 5 PB 100 2 LOT 4 BLK 9 LOT SIZE 80.000 X 120 OR 19261- 1674 082000 1 F/A/U 30-6005-020-0040 COC 25775-2922 07 2006 1
3660050200040	18635 SW 100 AVE	BTJ 2015 LLC	11860 SW 123 PL		POINT ROYALE SEC 5 PB 100-2 LOT 5 BLK 9 LOT SIZE 80.000 X 120 OR 11071-244 0481 6 F/A/U 30-6005-020-0050 COC 25846-1242/26083-0537 0707 1
3660050200050	18645 SW 100 AVE	CARLOS M BLANDON JTRSYADIRA BLANDON JTRS	733 NW 122 PL	MIAMI, FL 33182	POINT ROYALE SEC 5 PB 100-2 LOT 6 BLK 9 LOT SIZE 80,000 X 120 OR 14383-
3660050200060	18655 SW 100 AVE	LOUISE DANNIE TRSLOUISE DANNIE REVOCABLE TRUST	13462 SW 26 ST	MIRAMAR, FL 33027	1438 1289 1 COC 23158-2370 02 2005 4 F/A/U 30-6005-020-0060 POINT ROYALE SEC 5 PB 100-2 LOT 7 BLK 9 LOT SIZE 80.000 X 120 OR 16631-
3660050200070	18665 SW 100 AVE	ELIO E MACHADO & YVONNE E MACHADO	13431 SW 98 PL	MIAMI, FL 33176-6110	4384 1294 1 F/A/U 30-6005-020-0070 POINT ROYALE SEC 5 PB 100-2 LOT 8 BLK 9 LOT SIZE 80.000 X 120 OR 19108
3660050200080	18675 SW 100 AVE	CARIDAD LOPEZ	19640 BELAIRE DR	CUTILER BAY, FL 33157	0655 042000 1 F/A/U 30-6005-020-0080 POINT ROYALE SEC 5 PB 100-2 LOT 9 BLK 9 LOT SIZE 80.000 X 120 OR 16493-
3660050200090	18685 SW 100 AVE	BRYAN CHINCAROL A CHIN	13371 SW 193 TERR	MIAMI, FL 33177	1710 0794 1 COC 21734-1769 09 2003 1 F/A/U 30-6005-020-0090 POINT ROYALE SEC 5 PB 100-2 LOT 10 BLK 9 LOT SIZE 80.000 X 120 OR 21269-
3660050200100	18705 SW 100 AVE	HUBERT STEPHENS	18705 SW 100 AVE	MIAMI, FL 33157	2213 05/2003 4 F/A/U 30-6005-020-0100 COC 23918-4021 10 2005 1

ttachment "C" (page 15 of 1591 0195 1 F/A/U 30-6005-020 0110 3660050200110 18715 SW 100 AVE DERRICK A ROBINSON &W PAULETTE J 14610 SW 80 AVE MIAMI, FL 33158-2030 POINT ROYALE SEC 5 PB 100-2 LOT 12 BLK 9 LOT SIZE 78,000 X 120 OR 20401-16153 SW 73 PL PALMETTO BAY, FL 33157 1068 052002 1 F/A/U 30-6005-020-0120 3660050200120 | 18725 SW 100 AVE DYNASTY PROPERTIES OF SOUTHFLORIDA LLC POINT ROYALE SEC 5 PB 100-2 LOT 13 BLK 9 LOT SIZE 78.000 X 120 OR 18802-1521 0999 4 F/A/U 30-6005-020-0130 OR 23551-1855 062005 1 COC 26156-PALMETTO BAY INVESTMENTS INC. MIAMI LAKES, FL 33014-6509 0635 12 2007 4 3660050200130 18735 SW 100 AVE 7035 GLENEAGLE DR CHARAF INVESTMENT OF FL. INCASSESSMENT POINT WEST 4TH ADDN PB 107-67 LOTS 1 THRU 4 BLK 6 LOT SIZE 101584 SQ FT 121 INTERPARK BLVD STE 308 FAU 36.6005.052.0020 3660050520020 18722 S DIXIE HWY TECHNOLOGIES LTD SAN ANTONIO, TX 782.16-1852 POINT WEST 4TH ADDN PB 107-67 LOT 5 BLK 6 LOT SIZE 25453 SQ FT F/A/U 30-3660050520050 18690 S DIXIE HWY TROPICAL FINANCIAL CREDIT UNION 3050 CORPORATE WAY MIRAMAR, FL 33025 6005-052-0050 COC 25319-4554 01 2007 6 SECTION TWENTY-FOUR BEL-AIR PB 110-60 LOT 1 BLK 97 OR 17926-0623 1297 1 COC 23509-0459 05 2005 4 F/A/U 30-6005-055-0010 3660050550010 9741 SW 186 ST .ETICIA N NISHMAN 9741 SW 186 ST MIAMI, FL 33157-6938 SECTION TWENTY-FOUR BEL-AIR PB 110-60 LOT 2 BLK 97 OR 15237-3789 1091 1 DANILO ROSARIO MIAMI, FL 33157-6938 F/A/U 30-6005-055-0020 3660050550020 9731 SW 186 ST 9731 SW 186 ST SECTION TWENTY FOUR BEL-AIR PB 110-60 LOT 3 BLK 97 OR 17073-1557 0196 5 FRANCES PUIG &ELVIN J CASCO &W YAMILETT 3660050550030 9721 SW 186 ST ROMERO 9721 SW 186 ST MIAMI, FL 33157-6938 F/A/U 30-6005-055-0030 SECTION TWENTY-FOUR BEL-AIR PR 110-60 LOT 4 BLK 97 OR 19767-4209 062001 3660050550040 9711 SW 186 ST JOSE FUENTES 9711 SW 186 ST MIAMI, FL 33157-6938 1 F/A/U 30-6005-055-0040 SECTION TWENTY FOUR BEL-AIR PB 110-60 LOT 5 BLK 97 OR 11485-2524 0682 1 F/A/U 30-6005-055-0050 3660050550050 9701 SW 186 ST PENELOPE K ÇARD 16705 SW 100 CT MIAMI, FL 33157 SECTION TWENTY-FOUR BEL-AIR PB 110-60 LOT 6 BLK 97 OR 20418-4745 052002 9700 SW 185 TERR 4 F/A/U 30-6005-055-0060 3660050550060 9700 SW 185 TER JONATHON SIMMONDS &W ROSETA E MIAMI, FL 33157-6957 SECTION TWENTY FOUR BEL-AIR PB 110-60 LOT 7 BLK 97 OR 14843-2393 1290 1 3660050550070 9710 SW 185 TER NATALIE M REY 9710 SW 185 TER CUTLER BAY, FL 33157 F/A/U 30-6005-055-0070 SECTION TWENTY-FOUR BEL-AIR PB 110-60 LOT 8 BLK 97 OR 10911-1084 1080 1 F/A/U 30-6005-055-0080 3660050550080 | 9720 SW 185 TER HELEN E KIJEK 9720 SW 185 TERR MIAMI, FL 33157-6957 SECTION TWENTY-FOUR BEL-AIR PB 110-60 LOT 9 BLK 97 OR 10615-731 1279 1 3660050550090 | 9730 SW 185 TER M H NEGAHDARI &W SHOLEH 9730 SW 185 TERR MIAML, FL 33157-6957 F/A/U 30-6005-055-0090 SECTION TWENTY-FOUR BEL-AIR PB 110-60 LOT 10 BLK 97 OR 11786-1697 0583 1 3660050550100 | 9740 SW 185 TER MARIA DEL CARMEN A TITOSPEDRO BARROSO PADILLA 19740 SW 185 TER CUTLER BAY, FL 33157 F/A/U 30-6005-055-0100 QUAIL ROOST CENTER PB 115-26 LOT 2 BLK 1 LOT SIZE 221893 SQ FT OR 16770-1026 THRU 1030 0395 1 F/A/U 30-6005-061-0020 3660050610020 18605 S DIXIE HWY QUAIL ROOST INVESTORS JOINTVENTURE 1501 VENERA AVENUE MIAMI, FL 33146 OUAIL ROOST CENTER PB 115-26 LOT 3 BLK 1 LOT SIZE 50312 SQ FT OR 19128-3660050610030 18601 S DIXIE HWY CEDX CORP 3370 MARY ST MIAMI, FL 33133 3009 0500 4 F/A/U 30-6005-061-0030 COC 25936-0400 07 2007 5 POINT WEST 7TH ADDN PRITTE-56 LOT TO BLK 6 LOT SIZE 35942 SQ FT COC 3660050620010 18670 S DIXIE HWY CHARAF INVESTMENT OF FL. INC 6095 NW 167 ST # D-8 MIAMI, FL 33015-4313 21950-0063 12 2003 2 F/A/U 30-6005-062-0010 SOUTH DADE SHOPPING CENTER PB 123-68 TR A LESS COMM AT MOST SWLY COR OF TRIAITH N 20 DEGIE 110.22FT SI69 DEGIE 11.97FT FOR POBITH N 20 DEGIE 234,04FT S 69 DEG E 174,67FT S 20 DEG W 233,82FT N 69 DEG W 174,67FT TO SOUTH DADE SHOPPING LLCC/O PRINCIPAL REAL EST 801 GRAND AVE POB LOT SIZE 27,274 AC F/A/U 30-6005-067-3660050670010 118403 S DIXIE HWY INVESTORS DES MOINES, IA 50392 SOUTH DADE SHOPPING CENTER PB 123-68 PORT OF TR A DESC COMM AT MOST SWLY COR TRIA THIN 20 DEGIE 110.22FTS 69 DEGIE 11.97FT FOR POBITH N 20 DEG E 234,04FT S 69 DEG E 174,67FT S 20 DEG W 233,82FT N 69 DEG W 174.67FT TO POB LOT SIZE 40861 SQ FT FAU 30 6005 3660050670011 | 18591 S DIXIE HWY SOUTH DADE TWO LLC 5301 N FEDRAL HWY 350 BOCA RATON, FL. 33487 ROYALE POINT-TOWNVILLAS CONDO POINT ROYALE SEC 5 PB 100-2 LOT 1 THRU 17 BLK 10 LOT SIZE 4.01 AC AS DESC IN DECL OR 18896-401 F/A/U 30-6005-020-3660050860001 REFERENCE ONLY 0200 THRU 0360 F/A/U 30-6005-086-0001 ROYALE POINT-TOWNVILLAS CONDO PHI UNIT 18612 UNDIV 1768% INT IN COMMON ELEMENTS OFF REC 18896-401 OR 18935-1904 1299 1 COC 21341-0213 03 3660050860010 | 18612 SW 100 AVE 18612 | EDGAR J REGIDOR TRSREGIDOR FAMILY LIVING TR 1023 NW 134 PL MIAMI, FL 33182 2003 1 F/A/U 30 6005 086-0010 ROYALE POINT-TOWNVILLAS CONDO PHI UNIT 18614 UNDIV 1/68% INT IN COMMON 3660050860020 | 18614 SW 100 AVE 18614 | VICTOR MORALES & GRACE HERNANDEZ 18614 SW 100 AVE MIAMI, FL 33157-6904 ELEMENTS OFF REC 18896-401 OR 18935-1719 1299 1 F/A/U 30-6005-086-0020 ROYALE POINTETOWNVILLAS CONDO PHI UNIT 18616 UNDIV 1/68% INT IN COMMON U S BANK N A TRSC/O RUSHMORE LOAN MGMT SERV ELEMENTS OFF REC 18896-401 OR 18935-1506 19440/2628 1299 1 F/A/U 30-6005-086-0030 3660050860030 | 18616 SW 100 AVE 18616 | LLC 1755 WITTINGTON PL 400 DALLAS CENTER, TX 75234 ROYALE POINT-TOWNVILLAS CONDO PHI UNIT 18618 UNDIV 1768% INT IN COMMON ELEMENTS OFF REC 18896-401 OR 19014-4422 19407-3911 0101 1 F/A/U 30-3660050860040 | 18618 SW 100 AVE 18618 | DEL ESTE LL.C. 3500 MYSTIC POINTE DR # 401 6005-086-0040 MIAMI, FL 33180 ROYALE POINT-TOWNVILLAS CONDO PHI UNIT 18622 UNDIV 1768% INT IN COMMON ELEMENTS OFF REC 18896-401 F/A/U 30-6005-089-0050 OR 18946-3271/24438 3660050860050 18622 SW 100 AVE 18622 DYANNE DARBY 18622 SW 100 AVE MIAMI, FL 33157-6904 4677 0100 150 ROYALE POINT TOWNVILLAS CONDO PHI UNIT 18624 UNDIV 1768% INT IN COMMON ELEMENTS OFF REC 18896-401 OR 18975-2761 0100 1 F/A/U 30-6005-086-0060 3660050860060 18624 SW 100 AVE 18624 CLARICE ALMEIDA LEREM SEBASTIAO MENDES COC 23812-0066 09 2005 5 16421 SW 54 TER MIAMI, FL 33185 ROYALE POINT-TOWNVILLAS CONDO PHI UNIT 18626 UNDIV 1/68% INT IN COMMON ELEMENTS OFF REC 18896-401 COC 23365-3858 05 2005 1 F/A/U 30-6005-086-0070 COC 24557-1775 05 2006 1 3660050860070 18626 SW 100 AVE 18626 HORACIO J ORTIZ 18626 SW 100 AVE #18626 CUTLER BAY, FL 33157 ROYALE POINT-TOWNVILLAS CONDO PHI UNIT 18628 UNDIV 1768% INT IN COMMON ELEMENTS OFF REC 18896-401 OR 20972-3092 01 2003 1 COC 21863-2197 11 2003 1 F/A/U 30-6005-086-0080 3660050860080 18628 SW 100 AVE 18628 EDGAR J REGIDOR TRSREGIDOR FAMILY LIVING TRUST 1023 NW 134 PL MIAMI, FL 33182

Attachment "C" (page 16 of 21)

			,		, , , , , , , , , , , , , , , , , , ,
3660050860090	18632 SW 100 AVE 18632	A & R PROPERTY MANAGEMENT OF SOUTH FLORIDA LLC	15815 SW 102 PL	MIAMI, FL 33157	ROYALE POINT-TOWNVILLAS CONDO PHI UNIT 18632 UNDIV 1/68% INT IN COMMON ELEMENTS OFF REC 18896-401 OR 18975-2787 0100 1 F/A/U 30-6005-086-0090 ROYALE POINT-TOWNVILLAS CONDO PHI UNIT 18634 UNDIV 1768% INT IN COMMON
3660050860100	18634 SW 100 AVE 18634	JASON O HUTCHINGS & JANELLE H &JANICE H BOYCE HUTCHINGS	18634 SW 100 AVE #18634	MIAMI, FL 33157-6904	ELEMENTS OFF REC 18896-401 OR 18995-716 0200 1 F/A/U 30-6005-086-0100 CCC 25919-2711 09 2007 1 ROYALE POINT-TOWNVILLAS CONDO PHI UNIT 18636 UNDIV 1768% INT IN COMMON
3660050860110	18636 SW 100 AVE 18636	JERLENE JOSEPH TRS	11000 MARIN ST	CORAL GABLES, FL 33156-4228	ELEMENTS OF FREC 18896-401 OR 18946-3310 0100 1 F/A/U 30-6005-086-0110 CCC 25034-4141 25323-4222 1006 5 ROYALE POINT-TOWNVILLAS CONDO PHI UNIT 18638 UNDIV 1768% INT IN COMMON
3660050860120	18638 SW 100 AVE 18638	FRANCISCO AVILAMARIA E AVILA	15820 SW 106 TER	CUTLER BAY, FL 33196	ELEMENTS OFF REC 18896-401 OR 21045-1165 12 2002 1 F/A/U 30-6005-086- 0120
3660050860130	18642 SW 100 AVE 18642	SHEARLYN DENISE JACOBS	18642 SW 100 AVE 18642	MIAMI, FL 33157-6939	ROYALE POINT-TOWNVILLAS CONDO PHI UNIT 18642 UNDIV 1/68% INT IN COMMON ELEMENTS OFF REC 18896-401 OR 18975-2920 0200 1 F/A/U 30-6005-086-0130 ROYALE POINT-TOWNVILLAS CONDO PHI UNIT 18644 UNDIV 1/68% INT IN COMMON
3660050860140	18644 SW 100 AVF 18644	ZHIFU YOUHAIYAN JIANG	8340 SW 166	PALMETTO BAY, FL 33157	ELEMENTS OFF REC 18896-401 OR 18971-344 0100 1 F/A/U 30-6005-086-0140 COC 26114-0666 11 2007 1 TROYALE POINT-TOWNVILLAS CONDO PHI UNIT 18646 UNDIV 1768% INT IN COMMON
3660050860150	18646 SW 100 AVE 18646	ROBERT BRUNY	18646 SW 100 AVE #0	MIAMI, FL 33137	ELEMENTS OFF REC 18896-401 OR 19075-4019 0400 1 F/A/U 30-6005-086-0150 COC 25352-3320 01 2007 5
3660050860160	18648 SW 100 AVE 18648	CARLINE D BARNES	23955 SW 114 CT	HOMESTEAD, FL 33032	ROYALE POINT-TOWNVILLAS CONDO PHI UNIT 18648 UNDIV 1/68% INT IN COMMON ELEMENTS OFF REC 18896-401 OR 18946-3377 0100 1 F/A/U 30-6005-086-0160
3660050860170	18652 SW 100 AVE 18652	DWIGHT A & JOAN H JOHNSON	18652 SW 100 AVE	MIAMI, FL 33157-6939	ROYALE POINT-TOWNVILLAS CONDO UNIT 18652 UNDIV 1/68 INT IN COMMON ELEMENTS OFF REC 18896-401 OR 19327-4783 1000 1 F/A/U 30-6005-086-0170
3660050860180	18654 SW 100 AVE 18654	VIELKA DEL CARMEN OTERO	18654 SW 100 AVE	MIAMI, FL. 33157-6939	ROYALE POINT-TOWNVILLAS CONDO UNIT 18654 UNDIV 1/68 INT IN COMMON ELEMENTS OFF REC 18896-401 OR 19489-4417 0101 1 F/A/U 30-6005-086-0180 ROYALE POINT-TOWNVILLAS CONDO UNIT 18656 UNDIV 1768 INT IN COMMON
3660050860190	18656 SW 100 AVE 18656	MARIA ELENA AVILAFRANCISCO AVILA	15820 SW 106 TER	MIAMI, FL 33196	ELEMENTS OFF REC 18896-401 OR 19357-4454 1100 1 COC 22266-4225 04 2004 1 F/A/U 30-6005-086-0190 ROYALF POINT TOWNVILLAS CONDO UNIT 18658 UNDIV 1768 INT IN COMMON
3660050860200	18658 SW 100 AVE 18658	SENEN CORTIZA	18658 SW 100 AVENUE #18658	MIAMI, FL 33157	ELEMENTS OFF REC 18896-401 OR 19316-2610 1000 1 F/A/U 30-6005-086-0200 COC 24646-2205 05 2006 1 ROYALE POINT-TOWNVILLAS CONDO UNIT 18662 UNDIV 1/68 INT IN COMMON
3660050860210	18662 SW 100 AVE 18662	FELIPE LOPERAMADELYN LOPERA	1420 SW 101 AVE	MIAMI, FL 33157	FLEMENTS OFF REC 18896-401 OR 19392-0206 1100 1 COC 22812-1902 10 2004 4 F/A/U 30-6005-086-0210
3660050860220	18664 SW 100 AVE 18664	PRUDENCE D MALLARY	18664 SW 100 AVE	MIAMI, FL 33157-6939	ROYALE POINT-TOWNVILLAS CONDO UNIT 18664 UNDIV 1/68 INT IN COMMON ELEMENTS OFF RC: 18896-401 OR 19316-2433 1000 1 F/A/U 30-6005-086-0220 ROYALE POINT-TOWNVILLAS CONDO UNIT 18666 UNDIV 1/68 INT IN COMMON LLEMENTS OFF RC: 18896-401 OR 20680-1030 0702 1 COC 2:1933-4142.12
3660050860230	18666 SW 100 AVE 18666	YOISIS PEVIDA	18666 SW 100 AVE	MIAMI, FL 33157	2003 4 F/A/U 30-6005 086-0230 COC 24537-4576 02 2006 1
3660050860240	18668 SW 100 AVE 18668	LUCFI 1.Y CORREA	18668 SW 100 AVE	MIAMI, FL 33157-6939	ROYALE POINT-TOWNVILLAS CONDO UNIT 18668 UNDIV 1/68 INT IN COMMON ELEMENTS OFF REC 18896-401 OR 19327-4959 1000 1 F/A/U 30-6005-086-0240 ROYALE POINT-TOWNVILLAS CONDO UNIT 18872 UNDIV 1/68 INT IN COMMON CONTROL OF THE PO
3660050860250	18672 SW 100 AVE 18672	AUSTRY GALVAN	12915 SW 286TH ST	HOMESTEAD, FL 33033-7459	ELEMENTS OFF REC 18896-401 OR 20839-0736 1102 1 F/A/U 30-6005-086-0250 COC 26533-0240 07 2008 3 "ROYALE POINT TOWNVILL'AS CONDO UNIT 18674 UNDIV 1768 INT IN COMMON ELEMENTS OFF REC 18896-401 OR 20744-4112 0902 1 F/A/U 30-6005-086-0260
3660050860260	18674 SW 100 AVE 18674	THE ISLANDER BA CORP	10305 NW 41 ST UNIT 219	DORAL, FL 33178	MARRIAGE CTF SHANNON 04 2005 5 ROYALE POINT-TOWNVILLAS CONDO UNIT 18676 UNDIV 1768 INT IN COMMON
36600508 6 0270	18676 SW 100 AVE 18676	ROYALE POINT TOWNVILLAS CONDOC/O MIRZA BASULTO & ROBBINS LLP	14160 NW 77 CT STE 22	MIAMI LAKES, FL 33016	ELEMENTS OFF REC 18896-401 OR 19610-152 0301 1 F/A/U 30-6005-086-0270 COC 24515-1997 04 2006 1
3660050860280	18678 SW 100 AVE 18678	MAYRA T & JORGE L BORGES JR	18678 SW 100 AVE #18678	MIAMI, FL 33157-6939	ROYALE POINT-FOWNVILLAS CONDO UNIT 18678 UNDIV 1/68 INT IN COMMON ELEMENTS OFF REC 18896-401 OR 20907-2500 1202 1 F/A/U 30-6005-086-0280
3660050860290	18682 SW 100 AVE 18682	STEVEN A BARIMODIANA BARIMO	15645 SW 146 AVE	MIAMI, FL 33177	ROYALF POINT-TOWNVILLAS CONDO UNIT 18682 UNDIV 1/68 INT IN COMMON ELEMENTS OFF REC 18896-401 OR 19729-4189 0601 1 F/A/U 30-6005-086-0290
3660050860300	18684 SW 100 AVE 18684	ISADORE P INGRAM	18684 SW 100 AVE	MIAMI, FL 33157-6940	ROYALE POINT-TOWNVILLAS CONDO UNIT 18684 UNDIV 1/68 INT IN COMMON ELEMENTS OFF REC 18896-401 OR 19316-24/9 0900 1 F/A/U 30-6005-086-0300
3660050860310	18686 SW 100 AVE 18686	WALTER J BLACKSHIRE	18686 SW 100 AVE	MIAMI, FL 33157-6940	ROYALE POINT-TOWNVILLAS CONDO UNIT 18686 UNDIV 1/68 INT IN COMMON ELEMENTS OFF REC 18896-401 OR 19316-2530 0900 1 F/A/U 30-6005-086-0310 ROYALE POINT TOWNVILLAS CONDO UNIT 18688 UNDIV 1/68 INT IN COMMON
3660050860320	18688 SW 100 AVE 18688	JULIO PADILLAANA GIRALDO	18688 SW 100 AVE #18688	MIAMI, FL 33157	ELEMENTS OFF REC 18896-401 COC 22095-2124-12 2003-1 F/A/U 30-6005-086- 0320 COC 26516-0319-07 2008-3

Attachment "C" (page 17 of 21)
ROYALE POINT-TOWNVILLAS CONDO UNIT 18702 ONDIV 1768% INT IN COMMON ELEMENTS OFF REC 18896-401 OR 20017-4087 1101 1 COC 21955-0218 12 18702 SW 100 AVE MIAMI, FL 33157-6906 2003 1 F/A/U 30-6005-086-0330 3660050860330 18702 SW 100 AVE 18702 BERNER DUARTE ROYALF POINT-TOWNVILLAS CONDO UNIT 18704 UNDIV 1768% INT IN COMMON ELEMENTS OFF REC 18896-401 OR 19550-3178 03 2001 1 F/A/U 30-6005-086-0340 COC 24651-3356 06 2006 1 3660050860340 18704 SW 100 AVE 18704 TIFFANY S WHEELER 18704 SW 100 AVE MIAMI, FL 33157 ROYALE POINT-TOWNVILLAS CONDO UNIT 18706 UNDIV 1/68% INT IN COMMON ELEMENTS OFF REC 18896-401 OR 20603-1167 0802 1 F/A/U 30-6005-086-0350 3660050860350 | 18706 SW 100 AVE 18706 | ROBERT BRUNY 21223 SW 128 PL MIAMI, FL 33177 ROYALE POINT-TOWNVILLAS CONDO UNIT 18708 UNDIV 1768% INT IN COMMON ELEMENTS OFF REC 18896 401 OR 21127-1266 0303 1 COC 23766-3866 08 2005 1 F/A/U 30-6005-086-0360 COC 24944-1837 09 2006 1 3660050860360 | 18708 SW 100 AVE 18708 | PEDRO A HERNANDEZ &W JANET 18708 SW 100 AVE MIAMI, FL 33157-6906 ROYALE POINT-TOWNYILLAS CONDO UNIT 18712 UNDIV 1768% INT IN COMMON ELEMENTS OFF REC 18896-401 COC 23065-3022 01/05 4/23065-3023 F/A/U 30-3660050860370 | 18712 SW 100 AVE 18712 | JORGE F GONZALEZ 6631 SW 107 PL MIAMI, FL 33173 6005-086-0370 ROYALE POINT-TOWNVILLAS CONDO UNIT 18714 UNDIV 1768% INT IN COMMON ELEMENTS OFF REC 18896-401 OR 20862-2846 1202 1 COC 22419-3169 06 2004 1 F/A/U 30-6005-086-0380 3660050860380 18714 SW 100 AVE 18714 VALRIE CAMPBELL 18714 SW 100 AVE #18714 MIAMI, FL 33157-6906 ROYALE POINT-TOWNVILLAS CONDO UNIT 1871 6 UNDIV 1768% INT IN COMMON ELEMENTS OFF REC 18896-401 OR 20764-1297 102002 1 F/A/U 30-6005-086-0390 COC 24868-2121 08 2006 1 3660050860390 | 18716 SW 100 AVE 18716 | GEORGE HEFTYNICOLLETTA HEFTY 7860 SW 180 TER MIAMI, FL 33157 ROYALE POINT TOWNVILLAS CONDO UNIT 18718 UNDIV 1768% INT IN COMMON ELEMENTS OFF REC 18896-401 OR 19550-3194 03 2001 1 COC 22930-2256 12 2004 1 F/A/U 30-6005-086-0400 3660050860400 | 18718 SW 100 AVE 18718 | JULIO SILVA 18718 SW 100 AVE #18718 MIAMI, FL 33157-6906 ROYALE POINT TOWNVILLAS CONDO UNIT 18722 UNDIV 1768% INT IN COMMON ELEMENTS OF REC 18896-401 OR 19743-4356 0601 1 F/A/U 30-6005-086-0410 COC 26071-1102 11 2007 1 3660050860410 | 18722 SW 100 AVE 18722 | REYNIER REMY ANDINO 18722 SW 100 AVE MIAMI, FL 33157 ROYALE POINT-TOWNVILLAS CONDO UNIT 18724 UNDIV 1/68% INT IN COMMON ELEMENTS OFF REC 18896-401 OR 20726-2922 10/2002 1 F/A/U 30-6005-086-3660050860420 | 18724 SW 100 AVE 18724 | EDGAR J REGIDOR TRSREGIDOR FAMILY LIVING TRUST - : 1023 NW 134 PL MIAMI, FL 33182 ROYALE POINT-TOWNVILLAS CONDO UNIT 18726 UNDIV 1768% INT IN COMMON ELEMENTS OFF REC 18896-401 OR 20203-4439 01 2002 1 F/A/U 30-6005-086-3660050860430 | 18726 SW 100 AVE 18726 | MARIANO LOPEZ &W MARIA M BAEZ 18726 \$W 100 AVE MIAMI, FL 33157-6906 0430 ROYALE POINT TOWNVILLAS CONDO UNIT 18728 UNDIV 1768% INT IN COMMON 3660050860440 18728 SW 100 AVE 18728 ELIDA S VELAZQUEZ 18728 SW 100 AVE MIAMI, FL 33157-6906 ELEMENTS OFF REC 18896-401 OR 19745-1 0601 1 F/A/U 30-6005-086-0440 ROYALE POINT-TOWNVILLAS CONDO UNIT 18732 UNDIV 1/68% INT IN COMMON ELEMENTS OFF REC 18896-401 OR 19748-2471 0601 1 F/A/U 30-6005-086-0450 3660050860450 | 18732 SW 100 AVE 18732 | ARMENIO DA SILVA &W MARIA 18732 SW 100 AVE MIAMI, FL 33157-6984 ROYALE POINT-TOWNVILLAS CONDO UNIT 18734 UNDIV 1/68% INT IN COMMON ELEMENTS OFF REC 18896-401 OR 20938-3280 1202 1 F/A/U 30 6005-086-0460 3660050860460 | 18734 SW 100 AVE 18734 | FRANCISCO AVILAMARIA E AVILA 15820 SW 106 TER MIAMI, FL 33196 ROYALE POINT-TOWNVILLAS CONDO UNIT 18736 UNDIV 1768% INT IN COMMON ELEMENTS OFF REC 18896-401 OR 19861-3470 08 2001 1 COC 22462-3872 06 2004 1 F/A/U 30-6005-086-0470 COC 24211-2866 12 2005 5 3660050860470 | 18736 SW 100 AVE 18736 | MIRIAM GOMEZ 18736 SW 100 AVE CUTLER BAY, FL 33157 ROYALE POINT-TOWNVILLAS CONDO UNIT 18738 UNDIV 1768% INT IN COMMON ELEMENTS OFF REC 18896-401 OR 19745-64 0601 1 COC 22027-0712 01 2004 1 3660050860480 | 18738 SW 100 AVE 18738 | GILBERTO SOSA &W BEATRIZ TASCON MIAMI, FL 33157-6984 F/A/U 30-6005-086-0480 COC 26054-3865 11 2007 5 18738 SW 100 AVE ROYALE POINT-TOWNVILLAS CONDO UNIT 18742 UNDIV 1/68% INT IN COMMON ELEMENTS OFF REC 18896-401 OR 20203-4464 0202 1 F/A/U 30-6005-086-0490 3660050860490 | 18742 SW 100 AVE 18742 | KELWYN \$ LOVE 18742 SW 100 AVE MIAMI, FL 33157-6984 ROYALE POINT-TOWNVILLAS CONDO UNIT 18744 UNDIV 1/68% INT IN COMMON 3660050860500 |18744 SW 100 AVE 18744 |MADELINE VILA 18744 SW 100 AVE #18744 MIAMI, FL 33157-6984 ELEMENTS OFF REC 18896-401 OR 20315-2350 0302 1 F/A/U 30-6005-086-0500 ROYALE POINT-TOWNVILLAS CONDO UNIT 18746 UNDIV 1768% INT IN COMMON ELEMENTS OFF REC 18896-401 OR 20380-4424 04/02 1 COC 21826-2535 03 3660050860510 | 18746 SW 100 AVF. 18746 | OSCAR R REGIDORFRANCISCA Y REGIDOR 18746 SW 100 AVE #18746 MIAMI, FL 33157-6984 2003 4 F/A/U 30-6005-086-0510 ROYALE POINT-TOWNVILLAS CONDO UNIT 18748 UNDIV 1768% INT IN COMMON ELEMENTS OFF REC 18896-401 OR 20146-3019 01 2002 1 COC 23678-3082 08 2005 1 F/A/U 30-6005 086-0520 3660050860520 | 18748 SW 100 AVE 18748 | JAKEISHA D THOMPSON 850 N MIAMI AVE #309W MIAMI, FL 33136 ROYALE POINT-TOWNVILLAS CONDO UNIT 18752 UNDIV 1768% INT IN COMMON ELEMENTS OFF REC 18896-401 OR 20872-4880 12-2002 1 F/A/U 30-6005-086-0530 3660050860530 | 18752 SW 100 AVE 18752 | DAVID E ROMAN &W MYRTA 18752 SW 100AVE #18752 MIAMI, FL 33157-6984 ROYALE POINT-TOWNVILLAS CONDO UNIT 18754 LINDIV 1/68% INT IN COMMON ELEMENTS OFF REC 18896-401 OR 20264-1900 0302 1 F/A/U 30-6005-086-0540 3660050860540 18754 SW 100 AVE 18754 JAVIER J CANALES &W CAROLINE E 18754 SW 100 AVE MIAMI, FL 33157-6984 ROYALE POINT-TOWNVILLAS CONDO UNIT 18756 UNDIV 1768% INT IN COMMON ELEMENTS OFF REC 18896-401 OR 20134-0017 01 2002 1 COC 22462-1148 07 2004 1 F/A/U 30-6005-086-0550 COC 24871-0006 0806 1 3660050860550 | 18756 SW 100 AVE 18756 | GENE SPENCER JR 18756 SW 100 AVE #18756 CUTLER BAY, FL 33157-6984 ROYALE POINT-TOWNVILLAS CONDO UNIT 18758 UNDIV 1768% INT IN COMMON ELEMENTS OFF REC 18896-401 OR 20164-3599 01 2002 1 F/A/U 30-6005-086-0560 3660050860560 18758 SW 100 AVE 18758 STEPHEN POLLOCK 18758 SW 100 AVE MIAMI, FL 33157

Attachment "C" (page 18 of 21 OYALE POINT-TOWNVILLAS CONDO UNIT 18762 UNDIV 1/68% INT IN COMMON ELEMENTS OFF REC 18896-401 OR 20146-2712 01 2002 1 F/A/U 30-6005-086-0570 COC 25265-1974 12 2006 1 3660050860570 18762 SW 100 AVE 18762 VEDADO PLAZA MANAGEMENT LLC 3671 SW 139 CT MIAMI, FL 33175 ROYALE POINT-TOWNVILLAS CONDO UNIT 18764 UNDIV 1768% INT IN COMMON ELEMENTS OFF REC 18896-401 OR 20146-2638 01 2002 1 COC 21583-3614 08 MIAMI, FL 33157-6985 2003 1 F/A/U 30-6005-086-0580 3660050860580 | 18764 SW 100 AVE 18764 | ROGER B ZARATE & FLIZABETH ZARATE 18764 SW 100 AVE #18764 ROYALE POINT-TOWNVILLAS CONDO UNIT 18766 UNINV 1768% INT IN COMMON ELEMENTS OFF REC 18896-401 OR 20371-1322 04 2002 1 CQC 22280-4716 04 HILDA COUTO PRADAPNB 719 #1353 LUIS VIGOREAUX 2004 1 F/A/U 30-6005-086-0590 3660050860590 18766 SW 100 AVE 18766 AVE GARDEN HILLS PLAZA GUAYNABO, PR 00966 ROYALE POINT-TOWNVILLAS CONDO UNIT 18768 UNDIV 1768% INT IN COMMON ELEMENTS OFF REC 18896-401 OR 20971-4265 0103 1 COC 22777-0770 10 2004 1 F/A/U 30-6005-086-0600 18768 SW 100 AVE 18768 DYNASTY PROPERTIES OF SOUTHFLORIDA LLC 13500 SW 88 ST STE 131 MIAMI, FL. 33186 ROYALE POINT-TOWNVILLAS CONDO UNIT 18772 UNDIV 1768% INT IN COMMON ELEMENTS OFF REC 18896-401 OR 20371-1671 04 2002 1 F/A/U 30-6005-086-3660050860610 | 18772 SW 100 AVE 18772 | LACAN LLC 4611 S UNIVERSITY DR #219 DAVIE, FL 33328 0610 ROYALE POINT-TOWNVILLAS CONDO UNIT 18774 UNDIV 1/68% INT IN COMMON ELEMENTS OFF REC 18896-401 OR 20240-1088 0202 1 F/A/U 30-6005-086-0620 3660050860620 18774 SW 100 AVE 18774 FELIPE LOPERAMADELYN LOPERA 1420 SW 101 AVE MIAMI, FL 33174 ROYALE POINT TOWNVILLAS CONDO UNIT 18776 UNDIV 1768% INT IN COMMON ELEMENTS OFF REC 18896-401 OR 20234-3336 0202 1 COC 22117-2329 02 2004 1 F/A/U 30-6005-086-0630 18776 SW 100 AVE CUTLER BAY, FL 33157 3660050860630 | 18776 SW 100 AVE 18776 | SURUSH RAMPERSAD ROYALE POINT-TOWNVILLAS CONDO UNIT 18778 UNDIV 1/68% INT IN COMMON ELEMENTS OFF REC 18896-401 OR 20240-1003 0202 1 F/A/U 30-6005-086-0640 3660050860640 | 18778 SW 100 AVE 18778 | FREDERICK S BROWN &W MAXINE A 18778 SW 100 AVE MIAMI, FL. 33157-6985 ROYALE POINT-TOWNVILLAS CONDO UNIT 18602 UNDIV 1768% INT IN COMMON ELEMENTS OFF REC 18896-401 OR 20041-4682 10 2001 1 F/A/U 30-6005-086-0650 CUC 25528-4562 04 2007 1 3660050860650 18602 SW 100 AVE 18602 TO INVESTMENTS GROUP LLC 18999 BISCAYNE BLVD #205 AVENTURA, FL. 33180 ROYALE POINT-TOWNVILLAS CONDO UNIT 18604 UNDIV 1/68% INT IN COMMON ELEMENTS OFF REC 18896-401 OR 20109-2469 12 2001 1 COC 22707-0678 09 2004 1 F/A/U 30-6005-086-0660 3615 SW 142 CT MIAMI, FL 33175 3660050860660 18604 SW 100 AVE 18604 TATIANA LOPEZ PROYALE POINT-TOWNVILLAS CONDO UNIT 18506 UNDIV 1/68% INT IN COMMON ELEMENTS OFF REC 18896-401 OR 20824-2096 112002 1 F/A/U 30-6005-086-3660050860670 18606 SW 100 AVE 18606 ROBERT BRUNY 18606 SW 100 AVE MIAMI, FL 33157-6904 0670 ROYALE POINT-TOWNVILLAS CONDO UNIT 18608 UNDIV 1768% INT IN COMMON ELEMENTS OFF REC 18896-401 OR 19969-4730 10 2001 1 F/A/U 30-6005-086-18608 SW 100 AVE 18608 | ARMANDO NAVARRO &W MARIA P 18608 SW 100 AVE MIAMI, FL 33157-6904 0680 3660050860680 NUCED PLACE PB 164-22 T-21747 LOT 1 BLK 1 LOT SIZE 8910 SF FAU 36-6005 MIAMI, FL 33157 055-0110 OR 19290-2038 09/2000 2 (7) COC 24588-0001 05 2006 1 3660050970010 9760 SW 185 TFR 9760 SW 185 TERR IUBERT C STEPHENS NUCED PLACE PB 164-22 T-21747 LOT 2 BLK 1 LOT SIZE 6142 SF FAU 36-6005 055-0110 OR 19290-2038 09/2000 2 (7) 3660050970020 18530 SW 97 PL CHRISTOPHER BENITEZAMANDA I DE CUN 18530 SW 97 PL CUTLER BAY, FL 33157 NUCED PLACE PB 164-22 T-21747 LOT 3 BLK 1 LOT SIZE 6142 SF FAU 36-6005-055-0110 COC 24672-4329 06 2006 1 18560 SW 97 PL MIAMI, FL 33157-6908 18560 SW 97 PL PAULINE RICHARD &W DORREL 3660050970030 NUCED PLACE PB 164-22 T-21747 LOT 4 BLK 1 LOT SIZE 7539 SF FAU 36-6005-055-0110 OR 19290-2038 09/2000 2 (7) COC 25967-2238 09 2007 1 3660050970040 18590 SW 97 PL EDUARD RIMAR CARDENASMARIA ZOILA CARDENAS 18590 SW 97 Pt. CUTLER BAY, FL 33157 NUCED PLACE PB 164-22 T-21747 LOT 1 BLK 2 LOT SIZE 7404 SF FAU 36-6005-055-0110 OR 19290-2038 09/2000 2 (7) COC 25718-0846 06 2007 1 MIAMI, FL 33189 3660050970050 |18529 SW 97 PL LUIS ERNESTO LOPEZ 18529 SW 97 PL NUCED PLACE PB 164-22 T-21747 LOT 2 BLK 2 LOT SIZE 7749 SF FAU 36-6005-055-0110 OR 19290-2038 09/2000 2 (7) COC 24980-2146 10 2006 1 3660050970060 | 18559 SW 97 PL ALEXANDER ALVAREZ JTRSSANDRA LEYVA JTRS 18559 SW 97 PLACE CUTLER BAY, FL. 33157 NUCED PLACE PB 164-22 T-21747 LOT 3 BLK 2 LOT SIZE 7313 SF FAU 36-6005-055-0110 OR 19290-2038 09/2000 2 (7) 3660050970070 18589 SW 97 PL GUILLERMO DECUN 12721 SW 99 AVE MIAMI, FL. 33176-4920 VILLAS AT CUTLER BAY CONDO 5 56 40 SUB OF PB 1 4 BEG AT NW COR LOT 1 TH S306FT E337FT N329FT W337FT TO POBILESS N40FT FOR R/W AS DESC IN DECL OR 24457-2421 LOT SIZE 94960 SQ FT FAU 36 6005 001 0030 3660050980001 REFERENCE ONLY VILLAS AT CUTLER BAY CONDO UNIT AT UNDIV 0.0196% INT IN COMMON ELEMENTS OFF REC 24457-2421 OR 24248-2011 0206 2 3660050980010 |9760 SW 184 ST A1 DONALD DE ANGELIS 8030 SW 62 PL MIAMI, FL 33143 VILLAS AT CUTLER BAY CONDO UNIT A2 UNDIV 0.0224% INT IN COMMON ELEMENTS OFF REC 24457-2421 OR 24248-2011 0206 2 COC 25908-0819 08 2007 1 3660050980020 9760 SW 184 ST A2 ORLANDO ALVAREZ 9760 SW 184 ST SUITE A2 CUTLER BAY, FL 33157 VILLAS AT CUTLER BAY CONDO UNIT A3 UNDIV 0.0224% INT IN COMMON ELEMENTS MIAMI LAKES, FL 33016 OFF REC 24457-2421 OR 24248-2011 0206 2 COC 25093-2682 10 2006 1 3660050980030 9760 SW 184 ST A3 JOCHE L LLC 8004 NW 154 ST #208 VILLAS AT CUTLER BAY CONDO UNIT A4 UNDIV 0.0253% INT IN COMMON ELEMENTS OFF REC 24457-2421 OR 24248-2011 0206 2 COC 25089-3397 10 2006 1 CUTLER BAY, FL. 33186 3660050980040 | 9760 SW 184 ST A4 CUTLER LLC TRS184ST 02 2017 LAND TRUST 12227 SW 131 AVE VILLAS AT CUTLER BAY CONDO UNIT AS UNDIV 0.0224% INT IN COMMON ELEMENTS OFF REC 24457-2421 OR 24248-2011 0206 2 COC 26399-2397 05 2008 1 3660050980050 9760 SW 184 ST A5 DONALD DE ANGELIS 9760 SW 184 ST A5 CUTLER BAY, FL 33157 VILLAS AT CUTLER BAY CONDO UNIT A6 UNDIV 0.0197% INT IN COMMON ELEMENTS OFF REC 24457-2421 OR 24248-2011 0206 2 3660050980060 |9760 SW 184 ST A6 HORA LIBRE LLC 2801 NE 208 TERK #2FL AVENTURA, FL 33180 VILLAS AT CUTLER BAY CONDO UNIT A7 UNDIV 0.02.02% INT IN COMMON ELFMENTS OFF REC 24457-2421 OR 24248-2011 0206 2 3660050980070 |9760 SW 184 ST A7 AMBOA SERVICES LLC 15364 SW 151 TER MIAMI, FL 33196 VILLAS AT CUTLER BAY CONDO UNIT AS UNDIV 0.0202% INT IN COMMON ELEMENTS HIALEAH, FL 33014 OFF REC 24457-2421 OR 24248-2011 0206 2 3660050980080 9760 SW 184 ST A8 SUN INVEST LLC 4980 NW 165 ST #A15

Attachment "C" (page 19 of 21 VILLAS AT CUTLER BAY CONDO UNIT A9 UNDIV 0.0202% INT IN COMMON ELEMENTS DONALD DEANGELIS 8030 SW 62 PL MIAMI, FL 33143 OFF REC 24457-2421 OR 24248-2011 0206 2 3660050980090 9760 SW 184 ST A9 VILLAS AT CUTLER BAY CONDO UNIT ATO UNDIV 0.0202% INT IN COMMON ELEMENTS OFF REC 24457-2421 OR 24248-2011 0206 2 3660050980100 |9760 SW 184 ST A10 FOJHEZ LLC 7950 SW 195 TER MIAMI, FL 33157 VILLAS AT CUTLER BAY CONDO UNIT BT UNDIV 0.0173% INT IN COMMON ELEMENTS MIAMI, FL 33131 OFF REC 24457-2421 OR 24248-2011 0206 2 3660050980110 | 9760 SW 184 ST B1 INVERSORES 30 60 INC 31 SE 5 ST #515 VILLAS AT CUTLER BAY CONDO UNIT BZ UNDIV 0.0216% INT IN COMMON ELEMENTS 3660050980120 9760 SW 184 ST B2 SKAVIO LLC 2801 NE 208 TER 2 FLOOR AVENTURA, FL 33180 OFF REC 24457-2421 OR 24248-2011 0206 2 VILLAS AT CUTLER BAY CONDO UNIT B3 UNDIV 0.0216% INT IN COMMON ELEMENTS 3660050980130 9760 SW 184 ST B3 DANISA PROPERTY HOLDINGS LLC 4229 SW 154 CT MIAMI, FL 33185 OFF REC 24457-2421 OR 24248-2011 0206 2 COC 25607-4765 04 2007 1 VILLAS AT CUTLER BAY CONDO UNIT 84 UNDIV 0.0216% INT IN COMMON ELEMENTS. 3660050980140 9760 SW 184 ST B4 9760 SW 184 STREET LLC 6250 SW 43 ST MIAMI, FL 33155 OFF REC 24457-2421 OR 24248-2011 0206 2 COC 25717-0100 06 2007 1 VILLAS AT CUTLER BAY CONDO UNIT B5 UNDIV 0.0216% INT IN COMMON ELEMENTS 3660050980150 9760 SW 184 ST B5 9760 SW 184TH ST B5 MIAMI, FL 33157-6963 OFF REC 24457-2421 OR 24248-2011 0206 2 COC 25442-3048 02 2007 1 ALFONSO BERNAL &W ANA BERNAL VILLAS AT CUTLER BAY CONDO UNIT B6 UNDIV 0.0216% INT IN COMMON ELEMENTS OFF REC 24457-2421 OR 24248-2011 0206 2 COC 25169-3671 11 2006 1 MIAMI, FL 33157 3660050980160 | 9760 SW 184 ST B6 ROBERTO VARGAS 9760 SW 184 ST #B6 VILLAS AT CUTLER BAY CONDO UNIT B7 UNDIV 0.0216% INT IN COMMON ELEMENTS OFF REC 24457-2421 OR 24248-2011 0206 2 COC 25524-3158 04 2007 1 MIAMI, FL 33157 3660050980170 9760 SW 184 ST B7 EDWARD CHARLES BAKER 9760 SW 184 ST VILLAS AT CUTLER BAY CONDO UNIT B8 UNDIV 0.0216% INT IN COMMON ELEMENTS SILVIA LETICIA PERDOMOYANET LIMA CUTLER BAY, FL 33157 OFF REC 24457-2421 OR 24248-2011 0206 2 COC 25430-3065 03 2007 1 3660050980180 9760 SW 184 ST B8 9760 SW 184 ST B8 VILLAS AT CUTLER BAY CONDO UNIT 89 UNDIV 0.0173% INT IN COMMON ELEMENTS OFF REC 24457-2421 OR 24248-2011 0206 Z POSEIDON FLORIDA INVEST LLC 2801 NE 208 TER 2 FLR AVENTURA, FL 33180 3660050980190 9760 SW 184 ST B9 VILLAS AT CUTLER BAY CONDO UNIT BTO UNDIV 0.0202% INT IN COMMON ELEMENT'S OFF REC 24457-2421 OR 24248-2011 0206 2 3660050980200 9760 SW 184 ST B10 JUDEXY PINAR TOLEDO 9760 SW 184 ST B10 CUTLER BAY, FL 33157 VILLAS AT CUTLER BAY CONDO UNIT B11 UNDIV 0.0202% INT IN COMMON ELEMENTS OFF REC 24457-2421 OR 24248-2011 0206 2 3660050980210 9760 SW 184 ST B11 INVERSORES 30 60 INC 31 SW 5 ST #515 MIAMI, FL 33131 VILLAS AT CUTLER BAY CONDO UNIT B12 UNDIV 0.0202% INT IN COMMON 3660050980220 9760 SW 184 ST B12 ARGPRODUCT LLC 2801 NE 208 TER 2 FLOOR AVENTURA, FL 33180 ELEMENTS OFF REC 24457-2421 OR 24248-2011 0206 2 VILLAS AT CUTLER BAY CONDO UNIT B13 UNDIV 0.0202% INT IN COMMON EMIL NOVAKMARIA DANIELA POGGIOLI NOVAK ELEMENTS OFF REC 24457-2421 OR 24248-2011 0206 2 3660050980230 9760 SW 184 ST B13 790 SW 21 RD MIAMI, FL 33129 VILLAS AT CUTLER BAY CONDO UNIT B14 UNDIV 0.0202% INT IN COMMON ELEMENTS OFF REC 24457-2421 OR 24248-2011 0206 2 2801 NE 208 TER 2 FLR AVENTURA, FL 33180 3660050980240 9760 SW 184 ST B14 UP REAL ESTATE LLC VILLAS AT CUTLER BAY CONDO UNIT BTS DINDLY 0.0202% INT IN COMMON ELEMENTS OFF REC 24457-2421 OR 24248-2011 0206 2 COC 25786-0545 06 2007 1 3660050980250 9760 SW 184 ST B15 MORAZ6 LLC 10853 NW 7 ST #11-38 MIAMI, FL 33172 VILLAS AT CUTLER BAY CONDO UNIT B16 UNDIV 0.0202% INT IN COMMON 2801 NE 208 TER 2ND FLOOR ELEMENTS OFF REC 24457-2421 OR 24248-2011 0206 2 3660050980260 9760 SW 184 ST R16 MILLENNIUM CAPITAL INVEST LLC AVENTURA, FL 33180 VILLAS AT CUTLER BAY CONDO UNIT B17 UNDIV 0.0134% INT IN COMMON 3660050980270 9760 SW 184 ST B17 WIDMARCK N GARDONES 9760 SW 184 ST B17 CUTLER BAY, FL 33157 ELEMENTS OFF REC 24457-2421 OR 24248-2011 0206 2 VILLAS AT CUTLER BAY CONDO UNIT B18 UNDIV 0.0113% INT IN COMMON ELEMENTS OFF REC 24457-2421 OR 24248-2011 0206 2 3660050980280 9760 SW 184 ST B18 9760 SW 184 ST B18 CUTLER BAY, FL 33157 DAVID MIDENCE VILLAS AT CUTLER BAY CONDO UNIT C1 UNDIV 0.0224% INT IN COMMON ELEMENTS 3660050980290 9760 SW 184 ST C1 OFF REC 24457-2421 OR 24248-2011 0206 2 COC 25234-0834 12 2006 T YESID GONZALEZ &W LIGIA TORRES 9760 SW 184 ST C1 CUTLER BAY, FL 33157 VILLAS AT CUTLER BAY CONDO UNIT C2 UNDIV 0.0224% INT IN COMMON ELEMENTS 3660050980300 9760 SW 184 ST C2 YANNETT F HERNANDEZ & AMERICA L RODRIGUEZ 9760 SW 184 ST #C2 CUTLER BAY, FL 33157-6902 OFF REC 24457-2421 OR 24248-2011 0206 2 COC 25216-2613 11 2006 1 VILLAS AT CUTLER BAY CONDO UNIT C3 UNDIV 0.0224% INT IN COMMON ELEMENTS OFF REC 24457-2421 OR 24248-2011 0206 2 COC 25169-1956 11 2006 1 3660050980310 9760 SW 184 ST C3 FRESIA Z ROMERO PADILLAWILLIAM M VEGA 9760 SW 184 ST #D7 CUTLER BAY, FL 33157 VILLAS AT CUTLER BAY CONDO UNIT C4 UNDIV 0.0237% INT IN COMMON ELEMENTS OFF REC 24457-2421 OR 24248-2011 0206 2 COC 25858-0173 07 2007 1 3660050980320 | 9760 SW 184 ST C4 CAROLE LOGAN WENZEL &ANTHONY J LOGAN JTRS 9760 SW 184 ST #C4 CUTLER BAY, FL 33157-6902 VILLAS AT CUTLER BAY CONDO UNIT C5 UNDIV 0.0202% INT IN COMMON ELEMENTS MIAMI, FL 33169 OFF REC 24457-2421 OR 24248-2011 0206 2 3660050980330 9760 SW 184 ST C5 ALP MIA LLC 290 NW 165 ST STE PHS VILLAS AT CUTLER BAY CONDO UNIT C6 UNDIV 0.0202% INT IN COMMON ELEMENTS 3660050980340 9760 SW 184 ST C6 CEMAR LLC 2801 NE 208 TER 2 FLOOR AVENTURA, FL 33180 OFF REC 24457-2421 OR 24248-2011 0206 2 VILLAS AT CUTLER BAY CONDO UNIT C7 UNDIV 0.0202% INT IN COMMON ELEMENTS 2801 NE 208 TER 2 FLOOR OFF REC 24457-2421 OR 24248-2011 0206 2 3660050980350 9760 SW 184 ST C7 CEMAB LLC AVENTURA, FL 33180 VILLAS AT CUTLER BAY CONDO UNIT C8 UNDIV 0.0202% INT IN COMMON ELEMENTS OFF REC 24457-2421 OR 24248-2011 0206 2 COC 26199-4342 01 2008 1 MIAMI, FL 33185 3660050980360 9760 SW 184 ST C8 FAISAL MOHAMMED 14946 SW 34 ST VILLAS AT CUTLER BAY CONDO UNIT D1 UNDIV 0.0154% INT IN COMMON ELEMENTS OFF REC 24457-2421 OR 24248 2011 0206 2 3660050980370 9760 SW 184 ST D1 DONALD DEANGELIS 8030 SW 62 PL MIAMI, FL 33143 VILLAS AT CUTTER BAY CONDO UNIT D2 UNDIV 0.0154% INT IN COMMON ELEMENTS OFF REC 24457-2421 OR 24248-2011 0206 2 3660050980380 9760 SW 184 ST D2 DONALD DE ANGELIS 8030 SW 62 PL MIAMI, FL 33143

Attachment "C" (page 20 of 21)

					Attachment C (page 20 01 21)
3660050980390	9760 SW 184 ST D3	JOCHE A LLC	8004 NW 154 ST #208	MIAM! LAKES, FL 33016	VILLAS AT CUTLER BAY CONDO UNIT D3 UNDIV 0.0154% INT IN COMMON ELEMENTS OFF REC 24457-2421 OR 24248-2011 0206 2 COC 25102-1935 11 2006 1
3660050980400	9760 SW 184 ST D4	JOCHE L 11.C	8004 NW 154 ST #208	MIAMI LAKES, FL 33016	VILLAS AT CUTLER BAY CONDO UNIT D4 UNDIV 0.0154% INT IN COMMON ELEMENTS OFF REC 24457-2421 OR 24248-2011 0206 2 COC 25139-2065 11 2006 1 VILLAS AT CUTLER BAY CONDO UNIT D5 UNDIV 0.0154% INT IN COMMON ELEMENTS
3660050980410	9760 SW 184 ST D5	SUN INVESTILC	8030 SW 62 PL	MIAMI, FL 33143	OFF REC 24457-2421 OR 24248-2011 0206 2
3660050980420	9760 SW 184 ST D6	ALP MIA LLC	290 NW 165 ST STE PH5	MIAMI, FL 33169	VILLAS AT CUTLER BAY CONDO UNIT DE UNDIV 0.0154% INT IN COMMON ELEMENTS OFF REC 24457-2421 OR 24248-2011 0206 2 VILLAS AT CUTLER BAY CONDO UNIT D7 UNDIV 0.0154% INT IN COMMON ELEMENTS
3660050980430	9760 SW 184 ST D7	FOJHEZ LLC	7950 SW 195 TER	MIAMI, FL 33157	OFF REC 24457-2421 OR 24248-2011 0206 Z
3660050980440	9760 SW 184 ST D8	NEYRA 6900 LLC	8830 SW 129 TER	MIAMI, FL 33176	VILLAS AT CUTLER BAY CONDO UNIT DB UNDIV 0.0156% INT IN COMMON ELEMENTS OFF REC 24457-2421 OR 24248-2011 0206 2 VILLAS AT CUTLER BAY CONDO UNIT D9 UNDIV 0.0154% INT IN COMMON ELEMENTS
3660050980450	9760 SW 184 ST D9	ALP MIAMI LLC	290 NW 165 ST STE PH5	MIAMI, FL 33169	OFF REC 24457-2421 OR 24248-2011 0206 2 VILLAS AT CUTTER BAY CONDO UNIT 010 UNDIV 0.0154% INT IN COMMON
3660050980460	9760 SW 184 ST D10	DONALD DEANGELIS	8030 SW 62 PL	MIAMI, FL 33143	FLEMENTS OF REC 24457-2421 OR 24248-2011 0206 2 VILLAS AT CUTLER BAY CONDO UNIT D11 UNDIV 0.015496 INT IN COMMON
3660050980470	9760 SW 184 ST D11	DONALD DEANGELIS	8030 SW 62 Pt.	MIAMI, FL 33143	ELEMENT'S OFF REC 24457-2421 OR 24248-2011 0206 2
3660050980480	9760 SW 184 ST D12	ALP MIAMI LLC	290 NW 165 ST STE PH5	MIAMI, FL 33169	VILLAS AT CUTLER BAY CONDO UNIT DT2 UNDIV 0.0154% INT IN COMMON FLEMENTS OFF RFC 24457-2421 OR 24248-2011 0206 2 VILLAS AT CUTLER BAY CONDO UNIT DT3 UNDIV 0.0154% INT IN COMMON
3660050980490	9760 SW 184 ST D13	POSEIDON FLORIDA INVESTMENT LLC	2801 NE 208 TER 2ND FLOOR	AVENTURA, Fl. 33180	ELEMENTS OFF REC 24457-2421 OR 24248-2011 0206 2
3660050980500	9760 SW 184 ST D14	NEYRA 6900 LLC	8830 SW 129 TER	MIAMI, FL 33176	VILLAS AT CUTLER BAY CONDO UNIT D14 UNDIV 0.0154% INT IN COMMON ELEMENTS OFF REC 24457-2421 OR 24248-2011 0206 2 VILLAS AT CUTLER BAY CONDO UNIT D15 UNDIV 0.0154% INT IN COMMON
3660050980510	9760 SW 184 ST D15	DONALD DE ANGFLIS	8030 SW 62 PL	MIAMI, FL 33143	ELEMENTS OFF REC 24457-2421 OR 24248-2011 0206 2 VILAS AT CUTLER BAY CONDOUNT D16 UNDIV 0.015696 INT IN COMMON
3660050980520	9760 SW 184 ST D16	MHAG LLC	2801 NE 208 TER 2ND FLOOR	AVENTURA, FL 33180	ELEMENTS OF REC 24457-2421 OR 24248-2011 0206 2 VILLAS AT CUTTER BAY CONDO UNIT ET UNDIV 0.0082% INT IN COMMON ELEMENTS
3660050980530	9760 SW 184 ST E1	DONALD DE ANGELIS	8030 SW 62 PLACE	MIAMI, FL 33143	OFF REC 24457-2421 OR 24248-2011 0206 2
3660050980540	9760 SW 184 ST E2	SOL DEL ESTE LLC	290 NW 165 ST PH 5	MIAMI, FL 33169	VILLAS AT CUTLER BAY CONDO UNIT E2 UNDIV 0.0092% INT IN COMMON FLEMENTS OFF RFC 24457-2421 OR 24248-2011 0206 2



TOWN OF CUTLER BAY AFFIDAVIT OF POSTING

On July 2, 2018 , I posted a copy of the attached Notice on the following described property located at (18403 S Dixie Hwy). Photographs I took on said date of the Notice posted at location are below.

	Santiago Gonzalez (Print Name) (Signature)
HEARING #V-2018-025 (a) thru (f)	
HEARING DATE/TIME7/18/2018 a	t 8:00 PM
APPLICANTRoss Stores Inc	
LOCATION/FOLIO #18437 S Dixie H	Iwy

DATED THIS __2nd___ day of __July_______, 2018.

